E73, C29

State Heritage Inventory

Study Number Hornsby Heritage Study Stage 5

Item Name: 'Landskrona' - House and Garden Location: 48 Bundarra Avenue, Wahroonga



Caption: 'Landskrona' from the driveway entry

Copyright: GML, 2012 Image by: GML Image Date: July 2012 Image Number: Image Path: Image File: Thumb Nail Path: Thumb Nail File:

Image:

State Heritage Inventory

E73, C29

Study Number Hornsby Heritage Study Stage 5

Item Name: 'Landskrona' - House and Garden Location: 48 Bundarra Avenue, Wahroonga



Caption: View of garden at 'Landskrona' showing law, specimen trees and garden beds. Copyright: GML, 2012 Image by: Chris Betteridge for GML. Image Date: December 2012 Image Number: Image Path: Image File: Thumb Nail Path: Thumb Nail File:

SHI	Num	ber
-----	-----	-----

E74

Sydney

Cumberland

Study Number Hornsby Heritage Study Stage 5

State Heritage Inventory Item Name: Garden Location: 51 Bundarra Avenue, Wahroonga Address: 51 Bundarra Avenue Planning: Suburb / Nearest Historic Region: Wahroonga Town: Local Govt Area: Parish: Hornsby State: NSW County: Other/Former Names: Area/Group/Complex: Group ID: Aboriginal Area: Curtilage/Boundary: Landscape Item Type: Group: Parks, Category: Residential gardens garden and trees Owner: Mr G.P. Wotherspoon and Mrs D.M. Wotherspoon Admin Codes: Code 2: Code 3: Current Use: Residential Former Uses: Assessed Local Endorsed Local Significance: Significance: Exotic trees and shrubs and remnant indigenous trees have aesthetic Statement of Significance: significance at a Local level as evidence of tree layer of original pre-European settlement vegetation or regrowth thereof. Trees make a positive contribution to the streetscape of Bundarra Avenue and the Wahroonga (North) Conservation Area. Historical Notes or Provenance: Themes: National Theme State Theme Local Theme: Suburban homes Developing local, regional and Environment national economies / cultural landscape/ Horticulture Developing Australia's cultural Creative Landscape modification life Endeavour. Designer: Maker / Builder: Year Started: Year Circa: Completed:

Full Report with Images

State Heritage Inventory

E74

Study Number Hornsby Heritage Study Stage 5

Item Name:	Garden				
Location:	51 Bundarra	a Avenue, Wa	hroonga		
Physical Description:			,	Deodar) on front lav enous trees in rear (
Physical Condition:					
Modification Dates:	BA for alteratio	ns and additions	1997		
Recommended Management:	Retain significa	int trees and mair	ntain to prolong	Safe and Useful Life	e Expectancy
Management:	Retain on LEP	schedule.			
Further Comments:					
Criteria a)					
Criteria b)					
Criteria c)	significance at original pre-Eu	a local level as ev ropean settlemen ution to the stree	vidence of origin t vegetation or r	s trees have aesthe al garden and tree egrowth thereof. T rra Avenue and the	layer of rees make a
Criteria d)					
Criteria e)					
Criteria f)					
Criteria g)					
Integrity / Intactness:		en altered since l trees remain fror	•	dy but retains signi construction.	ficant
References:	Author	Title		Year	
Studies:	Author	Title	Number	Year	
	Perumal Murphy Wu Pty Ltd	Hornsby Shire Heritage Study		1993	
Parcels:	Parcel Code	Lot Number	Section	Plan Code	Plan Number
		Lot 117		DP	555779
Latitude:		Longitude:			
Location validity:		Spatial Accuracy:			
State Heritage Inventory Date: 19/03/2013		Full Report with Im	ages	dura la Chan	Page 2

This report was produced using the Heritage Database Software provided by the Heritage Branch, NSW Department of Planning.

State Heritage Inventory

E74

Study Number Hornsby Heritage Study Stage 5

					Oldge U
Item Name:	Garden				
Location:	51 Bundarra	i Avenue, Wa	hroonga		
Map Name:		Map Scale:			
AMG Zone:		Easting:		Northir	ng:
Listings:	Name:	Title:	Number:	Dat	te:
	Local Environmental Plan Heritage Study	Hornsby Shire Heritage Study (1993)		22.	07.94
Zoning:	Residential A (L	ow Density) und	ler the HSLE	EP 1994	
Owner's Name:	Mr G.P. Wother	spoon and Mrs [D.M. Wother	spoon	
Form Completed By:	Godden Macka	y Logan Heritage	e Consultant	ts (GML)	
Date Form Completed:	December 2012	2			
Information Sources:					
Data Entry:	Date First Entered:	1993 (HSHS)	Date Updated:	2012 (GML)	Status: Basic

E74

Hornsby Heritage Inventory

State Heritage Inventory

Study Number Hornsby Heritage Study Stage 5

Item Name: Garden

Location: 51 Bundarra Avenue, Wahroonga

Images:



Caption: Aerial photo showing 51 Bundarra Avenue (house marked with 'A' in red dot) with dense tree canopy in front garden and trees in back garden to south of pool.

Copyright: Google Earth, May 2012 Image by: Google Earth, May 2012 Image Date: May 2012 Image Number: Image Path: Image File: Thumb Nail Path: Thumb Nail File:

E74

Hornsby Heritage Inventory

State Heritage Inventory

Study Number Hornsby Heritage Study Stage 5

Item Name: Garden

Location: 51 Bundarra Avenue, Wahroonga



Caption: 51 Bundarra Avenue showing brick house with tiled roof and front garden with Deodar, ornamental flowering shrubs and remnant Turpentine on nature strip. Copyright: Chris Betteridge, Musecape for GML, May 2012 Image by: Chris Betteridge, Musecape for GML Image Date: May 2012 Image Number: Image Path: Image File: Thumb Nail Path: Thumb Nail File:

State Heritage Inventory

E75. C30

Study Number Hornsby Heritage Study Stage 5

Item Name: House & Garden Location: 54 Bundarra Avenue, Wahroonga Address: 54 Bundarra Avenue **Planning:** Suburb / Nearest **Historic Region:** Wahroonga Sydney Town: Local Govt Area: Parish: Hornsby State: NSW Cumberland County: Other/Former Names: Area/Group/Complex: Group ID: Aboriginal Area: Curtilage/Boundary: Built and Landscape Item Type: Group: Parks, Category: House and Gardens, Garden Trees **Owner:** Mrs M.B. Le Gay Brereton Admin Codes: Code 2: Code 3: Current Use: Residential Former Uses: Assessed Local Endorsed Local(garden) Significance: Significance: Statement of Distinguished, architect designed Inter-war house in remarkably intact condition Significance: on its original one acre lot, set in a mature garden with wide variety of cultural plantings and mature trees from period 1930-50 of high local significance within Wahroonga (North) Heritage Conservation Area. Associated with the Le Gay Brereton Family. The property at 54 Bundarra Avenue Wahroonga lies on part of a 1933 Historical Notes or subdivision of Alfred James Hordern's Highlands Estate. Highlands House on Provenance: over 60 acres of land had been built in the 1890s for Alfred Hordern (grandson of Anthony Hordern) and his wife Caroline. A large portion of the Highland Estate was subdivided for residential development in 1933 (DP 17375). Lot 15 of this subdivision, containing one acre, was purchased by Florence Mitchell, wife of Ernest Albert Mitchell, company director, and a mortgage immediately taken against the property, presumably for the construction of the subject house.1 The property was owned by William Waterman and his wife Helene Watermanvan Essen from 1939 until 1953 and by Frank Cook until 1963. The Honourable Russell Le Gay Brereton, Justice of the Supreme Court of NSW and his wife Mary purchased the property in 1963 and Mary Brereton remains the current owner. Russell Le Gay Brereton retained his position as judge of the Supreme Court of NSW from 1952 until his death in 1974. The house remains in family ownership on its original one acre site.

E75, C30

State Heritage Inventory

Study Number Hornsby Heritage Study Stage 5

Item Name:	House & Garden		
Location:	54 Bundarra Avenue, V	Vahroonga	
Themes:	National Theme	State Theme	Local Theme:
	Building settlements, towns and cities	Towns, suburbs and villages	Health and gentility Subdivisions
		Land tenure	Suburban Homes
		Law and order	
Designer:	Garden thought to be the wor Wahroonga; Windy Ridge, M		, Gordon Sykes (Highlands,
Maker / Builder:			
Year Started:	1933	Year Completed:	Circa:
Physical Description:	Large white Inter-war two-sto roof set well back from the stu proportions. Sun porch at lo Finely detailed throughout, w Butler's Pantry and adjacent tracks wind to the rear from th House is largely hidden from including a mature <i>Cedrus de</i> Island Pine), Quercus sp. (oa , <i>Syzygium</i> sp. and mature <i>C</i> northern boundary include <i>Ca</i> azaleas. Front garden plantin (Irish Strawberry). Pots of Cy house. Southern boundary p Box), <i>Grevillea robusta</i> (Silky Poplar). Former tennis court bordered with upright sandsto former tennis court. Cannas a <i>Syagrus romanzoffianum</i> (Co	reet within a landscaped wer level with balcony over ith intact joinery, ceilings kitchen are unusually origination with intact joinery, ceilings kitchen are unusually origination with intact joinery, ceilings include and low plin advised and low plin view (from the public dor advised and low plin advised and low plin advised and low plin advised and advised and antings include <i>Murraya pan</i> mbidium orchids on terration and <i>Populus nigra</i> at western end of garder one edging. <i>Kentia</i> palms along western boundary for a SW corn	garden of generous ver, elegant arched entry. (ground floor only). ginal. Sandstone driveway oth brick and iron fence. main) by garden plantings, <i>aria heterophylla</i> (Norfolk eus (Kurrajong), cypresses, ens. Plantings along <i>a Nicolai, Prunus</i> sp., <i>iculata</i> and <i>Arbutus unedo</i> ice on northern side of <i>emon confertus</i> (Brush 'Stricta' (Lombardy n is now lawn area s between garage and fence. Group of three er.
Physical Condition:	Three large mature liquid am streetscape of Bundarra Aver House – Good; Garden – ger during prolonged dry period in The one surviving specimen of row inside the front boundary adjoining specimen of Querce	nue (outside number 54.) nerally good although sor n early 2000s, with some of Populus deltoides (Co is still alive but has falle) ne plantings suffered dieback in tree canopies. ttonwood) from a former
Modification Dates:	No Development or Building	applications	

E75, C30

State Heritage Inventory

Study Number Hornsby Heritage Study Stage 5

Item Name:	House & Ga	rden			
Location:	54 Bundarra	Avenue, W	/ahroonga		
Recommended Management:	Conserve and values.	maintain house	e and garden to re	etain and conserve h	eritage
Management:	Retain on LEP	schedule and	extend to include	house as well as ga	rden.
Further Comments:	House inspecti	on and discuss	ion with owners	carried out 6 Decemb	per 2012.
Criteria a)		rly estates for a	•	ce of the subdivision ion of significant, arc	
Criteria b)	Associated with	n Le Gay Brere	ton family.		
Criteria c)	plantings and t	rees from perio	•	with wide variety of h local aesthetic sign on Area.	
Criteria d)					
Criteria e)					
Criteria f)		•	ubstantial houses emains on its orig	s and gardens establ inal allotment.	ished in the
Criteria g)					
Integrity / Intactness:	Garden has be features and pl		e 1993 Heritage	Study but retains its	significant
References:	Author	Title		Year	
Studies:	Author	Title	Number	Year	
	Perumal Murphy Wu Pty Ltd	Hornsby Shire Heritage Study	L344	1993	
Parcels:	Parcel Code	Lot Number	Section	Plan Code	Plan Number
		Lot 15		DP	17375
Latitude:		Longitude:			
Location validity:		Spatial Accuracy:			
Map Name:		Map Scale:			
AMG Zone:		Easting:		Northing:	
State Heritage Inventory Date: 19/03/2013		Full Report with	Images		Page 3

SHI Number

State Heritage Inventory

E75, C30

Study Number Hornsby Heritage Study Stage 5

Item Name: House & Garden

Location:	54	Bundarra	Avenue,	Wahroonga

Listings:	Name:	Title:	Number:	Date:
	Local Environmental Plan Heritage Study	Hornsby Shire Heritage Study (1993)		22.07.94
Zoning:	Residential A (L	ow Density) u	nder the HS	SLEP 1994
Owner's Name:	Mrs M.B. Le Ga	y Brereton		
Form Completed By:	Godden Macka	y Logan Herita	ige Consulta	ants (GML)
Date Form Completed:	July 2012			
Information Sources:	Local Government (1780954)			
Data Entry:	Date First Entered:	1993 (Hornsby Heritage Study)	Date Updated:	2012 (GML) Status: Basic

E75, C30

State Heritage Inventory

Study Number Hornsby Heritage Study Stage 5

Item Name: House & Garden Location: 54 Bundarra Avenue, Wahroonga

Image:



Caption: Air photo of 54 Bundarra Avenue with house indicated by 'A' in red dot Copyright: GML, 2012 Image by: Google Maps Image Date: April 2012 Image Number: Image Path: Image File: Thumb Nail Path: Thumb Nail File:

E75, C30

State Heritage Inventory

Study Number Hornsby Heritage Study Stage 5

Item Name: House & Garden

Location: 54 Bundarra Avenue, Wahroonga



Caption: 54 Bundarra Avenue. View to house from front garden showing mature tree plantings and shrubberies.

Copyright: GML, 2012 Image by: GML Image Date: April 2012 Image Number: Image Path: Image File: Thumb Nail Path: Thumb Nail File:

E75, C30

State Heritage Inventory

Study Number Hornsby Heritage Study Stage 5

Item Name: House & Garden

Location: 54 Bundarra Avenue, Wahroonga



Caption: 54 Bundarra Avenue, stone vehicle tracks lead along south side of property from street to garage paved car parking area and garage at rear of house. Copyright: GML, 2012 Image by: Chris Betteridge, 6 December 2012 Image Date: April 2012 Image Number: Image Path: Image File: Thumb Nail Path: Thumb Nail File:

¹ CT 4705-240, Department of Lands

E75, C30

State Heritage Inventory

Study Number Hornsby Heritage Study Stage 5

Item Name: House & Garden Location: 54 Bundarra Avenue, Wahroonga




Caption: Front entrance, sunroom to right was part of the original construction and later enclosed. Copyright: GML, 2012 Image by: Sheridan Burke, 2012. Image Date: April 2012 Image Number: Image Path: Image File: Thumb Nail Path: Thumb Nail File:

E75, C30

State Heritage Inventory

Study Number Hornsby Heritage Study Stage 5

Item Name: House & Garden Location: 54 Bundarra Avenue, Wahroonga



Caption: Entrance detailing Copyright: GML, 2012 Image by: Sheridan Burke, 2012. Image Date: April 2012 Image Number: Image Path: Image File: Thumb Nail Path: Thumb Nail File:

E75, C30

State Heritage Inventory

Study Number Hornsby Heritage Study Stage 5

Item Name: House & Garden Location: 54 Bundarra Avenue, Wahroonga



Caption: Main living areas open to c1937 paved terrace. To the right is the service wing and integrated garages. Copyright: GML, 2012 Image by: Sheridan Burke, 2012. Image Date: April 2012 Image Number: Image Path: Image File: Thumb Nail Path: Thumb Nail File:

E75, C30

State Heritage Inventory

Study Number Hornsby Heritage Study Stage 5

Item Name: House & Garden Location: 54 Bundarra Avenue, Wahroonga




Caption: Former tennis court to rear Copyright: GML, 2012 Image by: Sheridan Burke, 2012. Image Date: April 2012 Image Number: Image Path: Image File: Thumb Nail Path: Thumb Nail File:

E75, C30

State Heritage Inventory

Study Number Hornsby Heritage Study Stage 5

Item Name: House & Garden Location: 54 Bundarra Avenue, Wahroonga



Caption: Entrance hall and stair Copyright: GML, 2012 Image by: Sheridan Burke, 2012. Image Date: April 2012 Image Number: Image Path: Image File: Thumb Nail Path: Thumb Nail File:

State Heritage Inventory

E75, C30

Study Number Hornsby Heritage Study Stage 5

Item Name: House & Garden Location: 54 Bundarra Avenue, Wahroonga




Caption: Living Room opens to terrace Copyright: GML, 2012 Image by: Sheridan Burke, 2012. Image Date: April 2012 Image Number: Image Path: Image File: Thumb Nail Path: Thumb Nail File:

State Heritage Inventory

E75, C30

Study Number Hornsby Heritage Study Stage 5

Item Name: House & Garden Location: 54 Bundarra Avenue, Wahroonga




Caption: Dining Room opens to sun porch Copyright: GML, 2012 Image by: Sheridan Burke, 2012. Image Date: April 2012 Image Number: Image Path: Image File: Thumb Nail Path: Thumb Nail File:

State Heritage Inventory

E75, C30

Study Number Hornsby Heritage Study Stage 5

Item Name: House & Garden Location: 54 Bundarra Avenue, Wahroonga



Caption: Butler's Pantry opens to Kitchen Copyright: GML, 2012 Image by: Sheridan Burke, 2012. Image Date: April 2012 Image Number: Image Path: Image File: Thumb Nail Path: Thumb Nail File:

State Heritage Inventory Date: 19/03/2013

Hornsby Heritage Inventory

E75, C30

State Heritage Inventory

Study Number Hornsby Heritage Study Stage 5

Item Name: House & Garden Location: 54 Bundarra Avenue, Wahroonga



Caption: Original kitchen cupboards and tiling Copyright: GML, 2012 Image by: Sheridan Burke, 2012. Image Date: April 2012 Image Number: Image Path: Image File: Thumb Nail Path: Thumb Nail File:

SHI	Num	ber
-----	-----	-----

State Heritage Inventory

E76

Study Number Hornsby Heritage Study Stage 5

					Stage 5
Item Name:	Garden				
Location:	55, 57 and 57A Bundarr	a Avenu	ie, Wahroo	nga	
Address:	55, 57 and 57A Bundarra Ave	enue	Planning:	_	
Suburb / Nearest Town:	Wahroonga		Historic Re	egion:	Sydney
Local Govt Area:	Hornsby		Parish:		
State:	NSW		County:		Cumberland
Other/Former Names: Area/Group/Complex: Aboriginal Area: Curtilage/Boundary:			Group ID:		
Item Type:	Landscape	Group:	Parks, gardens and trees	Category:	Residential garden
Owner:	No. 55 – Mr J.S.C. Wong and	Mrs E.E. V	Wong		
	No. 57 – Mr N. Patel and Mrs	R. Patel			
	No. 57A – Mr W. Chow and Mrs S.Y.L. Chow				
Admin Codes:		Code 2:		Code 3:	
Current Use:	Residential				
Former Uses:					
Assessed Significance:	Local	Endorse Significa	-	Local	
Statement of Significance:	No. 55 - Existing LEP listing retrees in garden of former 55 E			e indigenous	Blackbutt
	No. 57 and 57A - Remnant tre evidence of tree layer of origin thereof. Trees make a positiv Avenue and the Wahroonga (considered to have heritage s	nal pre-Eur ve contribut North) Cor	ropean settlem tion to the stre nservation Are	nent vegetatio etscape of B	on or regrowth undarra
Historical Notes or Provenance:	Mix of remnant indigenous tre with original houses.	e and exo	tic ornamental	plantings co	ntemporary
Themes:	National Theme	State Th	eme	Local Then	ne:
				Suburban h	omes
				The natural	landscape

The natural landscape Landscape modification

Designer:

State Heritage Inventory Date: 19/03/2013

State Heritage Inventory

E76

	Study Number
Hornsby Herita	ige Study
	Stage 5

Item Name: Garden

Location: 55, 57 and 57A Bundarra Avenue, Wahroonga

Maker / Builder:	
Year Started:	Year Circa: N/A Completed:
Physical Description:	No. 55 - Subdivision since the 1993 Heritage Study has resulted in the demolition of previous houses and erection of new ones, with 55 at the rear of 57 Bundarra Avenue.
	No. 57A - Recent garden of recent two-storey house including two remnant mature indigenous eucalypts in front garden.
Physical Condition:	
Modification Dates:	No. 55 Bundarra - DA and construction certificate for dwelling 1999
	No. 57 Bundarra – Two BAs for demolition of existing dwelling and construction of a new dwelling 1998/1999, DA and construction certificate for in-ground swimming pool 1999, Section 96(2) DA for approved in-ground swimming pool 1999.
	No. 57A Bundarra – BA for demolition of existing dwelling and construction of a new dwelling 1998, DA and construction certificate for in-ground swimming pool 1999, DA and construction certificate for erection of front fence and gate 2008/2009, Tree application 2008.
Recommended Management:	
Management:	Remove from LEP schedule and use Tree Preservation Order for remnant native trees.
Further Comments:	
Criteria a)	
Criteria b)	
Criteria c)	No. 57A - Remnant trees have aesthetic significance at a local level as evidence of tree layer of original pre-European settlement vegetation or regrowth thereof. Trees make a positive contribution to the streetscape of Bundarra Avenue and the Wahroonga (North) Conservation Area.
Criteria d)	
Criteria e)	
Criteria f)	
Criteria g)	

State Heritage Inventory

E76

Study Number Hornsby Heritage Study Stage 5

	Garden 55, 57 and 5	7A Bundarra	Avenue. '	Wahroonga	0	
Integrity / Intactness:	Trees appeared in good condition at time of review but this assessments needs to be corroborated by a qualified arborist.					
References:	Author	Title		Year		
Studies:	Author	Title	Number	Year		
	Perumal Murphy Wu Pty Ltd	Hornsby Shire Heritage Study	L363	1993		
Parcels:	Parcel Code	Lot Number	Section	Plan Code	Plan Number	
		Lot 141-143		DP	881238	
Latitude:		Longitude:				
Location validity:		Spatial Accuracy:				
Map Name:		Map Scale:				
AMG Zone:		Easting:		Northing:		
Listings:	Name:	Title:	Number:	Date:		
	Local Environmental Plan Heritage Study	Hornsby Shire Heritage Study (1993)		22.07.94		
Zoning:	Residential A (Low Density) under the HSLEP 1994.					
Owner's Name:	No. 55 – Mr J.S.C. Wong and Mrs E.E. Wong					
	No. 57 – Mr N. Patel and Mrs R. Patel					
	No. 57A – Mr W. Chow and Mrs S.Y.L. Chow					
Form Completed By:	Godden Mackay Logan Heritage Consultants (GML)					
Date Form Completed:	July 2012					
Information Sources:						
Data Entry:		1993 (Hornsby Shire Heritage Study)	Date Updated:	2012 (GML) Statu	s: Basic	

E76

Hornsby Heritage Inventory

State Heritage Inventory

Study Number Hornsby Heritage Study Stage 5

Item Name: Garden

Location: 55, 57 and 57A Bundarra Avenue, Wahroonga

Images:



Caption: Aerial photo showing 55 Bundarra Avenue (house with tennis court) on subdivision lot at rear of 57 Bundarra Avenue. 57A Bundarra Avenue (centre with pool at rear) and dense tree canopy in front garden.

Copyright: Google Earth, GML 2012 Image by: Google Earth, Musecape, for GML 2012 Image Date: July 2012 Image Number: Image Path: Image File: Thumb Nail Path: Thumb Nail File:

E76

Hornsby Heritage Inventory

State Heritage Inventory

Study Number Hornsby Heritage Study Stage 5

Item Name: Garden

Location: 55, 57 and 57A Bundarra Avenue, Wahroonga



Caption: 57A Bundarra Avenue, showing recent two-storey house and new garden with remnant indigenous trees in garden. Copyright: Google Earth, GML 2012 Image by: Google Earth, Musecape for GML Image Date: May 2012 Image Number: Image Path: Image File: Thumb Nail Path: Thumb Nail File:

					SHI Number
H	lornsby Heritage Inv	rentory	7		E77
	State Heritage Inventory ne: Garden on: 1 Pacific Highway, Wahr	000003	Horn	sby Heritaç	^{Study Number} ge Study Stage 5
Address:	1 Pacific Highway	oonya	Planning	•	
Suburb / Nearest Town:	Wahroonga		Historic		Sydney
Local Govt Area: State: Other/Former Names:	Hornsby NSW		Parish: County:		Cumberland
Area/Group/ Complex: Aboriginal Area: Curtilage/ Boundary:			Group ID	:	
Item Type:	Landscape	Group:	Parks, gardens and trees	Category:	Residential garden
Owner:	Mr L.M.A. Elliott and Mr L.N. Elliot	t and Mrs D	.M. Elliott		
Admin Codes:		Code 2:		Code 3:	
Current Use:	Residential				
Former Uses:					
Assessed Significance:	Local	Endorsed Significar		Local	
Statement of Significance:	Landmark palm trees and other re and aesthetic significance derived		-		
Historical Notes or Provenance:					
Themes:	National Theme	State The	me	Local Then	ne:
	Developing local, regional and national economies / Developing Australia's cultural life	Environment – cultural landscape / Creative Endeavour.		Landscape modification	
Designer:					
Maker / Builder:					
Year Started:		Year Complete	d:	Circa:	1930s
Physical	Domestic garden at major road int	tersection w	ith two c193	80s mature sp	ecimens of
State Heritage Inventor Date: 19/03/2013	y Full Report with Ir	nages			Page 1
This	report was produced using the Heritage Database Software provided b	w the Heritage Branch	NSW Department of DI	anning	

State Heritage Inventory

E77

Study Number Hornsby Heritage Study Stage 5

Item Na	me: Garden				
Location: 1 Pacific Highway, Wahroonga					
Description:	 Phoenix canariensis (Canary Island Date Palm) with trunks 8-10 metres high. Brick front fence with steel pipe and hedge of <i>Ligustrum</i> sp. (a small-leaved privet), <i>Lantana montevidensis</i> and <i>Hedera helix</i> (Ivy) probably contemporary with palms and probably all relating to an earlier house on the site than the current c1960s brick residence. Other trees on the site include a smaller specimen of <i>P. canariensis</i>, probably self-sown from the older trees, a golden cypress and <i>Ligustrum lucidum</i> (Large-leaved Privet) to the rear of the house. The house at 3 Pacific Highway is an Inter-war brick bungalow with arched front porch, two cypresses in the front garden and a similar brick and steel pipe front fence to that at No.1. Properties adjoining to the southwest are as follows: No.2. Pennant Hills Road is a c1960s house with a front hedge of Cotoneaster sp., a deodar in the front garden and cypresses beside the drive. No.4. Pennant Hills Road is an Inter-war house with jerkin-head gabled roof. There is a very large specimen of <i>Eucalyptus saligna</i> (Sydney Blue Gum) on the front boundary, a fan palm (<i>Trachycarpus</i> sp.) to right of drive and old azaleas in front of porch. No.6 is a c1940s house with an overgrown front garden. 				
Physical Condition:	Tree canopies appeared generally healthy at time of inspection but detailed analysis of condition requires assessment by arborist.				
Modification Dates:					
Recommended Management:	Hedge must be kept pruned to prevent flowering and fruiting. Specimen of Sydney Blue Gum at front of 4 Pennant Hills Road will be protected under Tree Preservation Order (TPO). Manage site to retain and conserve palms, fence and hedge.				
Management:	Retain on LEP Schedule.				
Further Comments:					
Criteria a)					
Criteria b)					
Criteria c)	Landmark palm trees and other remnants of an earlier garden with local historical				
	and aesthetic significance derived from their species and horticultural qualities.				
Criteria d)					
Criteria e)					
Criteria f)					
Criteria g)					

State Heritage Inventory

E77

Study Number Hornsby Heritage Study Stage 5

Itom Nor	me: Garden				Stage 5	
Location: 1 Pacific Highway, Wahroonga						
Integrity / Intactness:	Remnant mature trees are evidence of original plantings.					
References:	Author	Title		Year		
Studies:	Author	Title	Number	Year		
	Perumal Murphy Wu Pty Ltd	Hornsby Shire Heritage Study	L4	1993		
Parcels:	Parcel Code	Lot Number	Section	Plan Code	Plan Number	
		Pt Lot A		DP	9921	
Latitude:		Longitude:				
Location validity:		Spatial Accuracy:				
Map Name:	Map Scale:					
AMG Zone:		Easting:		Northing:		
		Easting.		Northing.		
Listings:	Name:	Title:	Number:	Date:		
	Name: Local Environmental Plan Heritage Study	Title: Hornsby Shire Heritage Study	Number:	-		
	Local Environmental Plan Heritage	Title: Hornsby Shire Heritage Study (1993)		Date:		
Listings:	Local Environmental Plan Heritage Study	Title: Hornsby Shire Heritage Study (1993) Density) under	the HSLEP 1994	Date: 22.07.94		
Listings: Zoning:	Local Environmental Plan Heritage Study Residential A (Low	Title: Hornsby Shire Heritage Study (1993) Density) under	the HSLEP 1994 and Mrs D.M. Ellio	Date: 22.07.94		
Listings: Zoning: Owner's Name: Form Completed	Local Environmental Plan Heritage Study Residential A (Low Mr L.M.A. Elliott an	Title: Hornsby Shire Heritage Study (1993) Density) under	the HSLEP 1994 and Mrs D.M. Ellio	Date: 22.07.94		
Listings: Zoning: Owner's Name: Form Completed By: Date Form	Local Environmental Plan Heritage Study Residential A (Low Mr L.M.A. Elliott an Godden Mackay Lo	Title: Hornsby Shire Heritage Study (1993) Density) under	the HSLEP 1994 and Mrs D.M. Ellio	Date: 22.07.94		
Listings: Zoning: Owner's Name: Form Completed By: Date Form Completed: Information	Local Environmental Plan Heritage Study Residential A (Low Mr L.M.A. Elliott an Godden Mackay Lo December 2012	Title: Hornsby Shire Heritage Study (1993) Density) under	the HSLEP 1994 and Mrs D.M. Ellio	Date: 22.07.94	tus: Basic	

This report was produced using the Heritage Database Software provided by the Heritage Branch, NSW Department of Planning.

9

E77

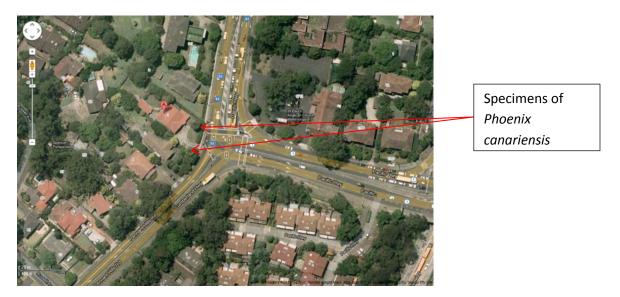
Hornsby Heritage Inventory

State Heritage Inventory

Study Number Hornsby Heritage Study Stage 5

Item Name: Garden		
Location: 1 Pacific High	way, Wahr	oonga
Entered:		Updated:
	1993 (Hornsby Shire Heritage Study)	2012 (GML)

Images:



Caption: photo of intersection of Pennant Hills Road and Pacific Highway showing location of historic palms at 1 Pacific Highway. Copyright: Google Earth, GML 2012 Image by: Google Earth, Musecape for GML Image Date: May 2012 Image Number: Image Path: Image File: Thumb Nail Path: Thumb Nail File:

E77

Hornsby Heritage Inventory

State Heritage Inventory

Study Number Hornsby Heritage Study Stage 5

Item Name: Garden Location: 1 Pacific Highway, Wahroonga



Caption: View across intersection to 1 Pacific Highway showing landmark quality of two *Phoenix canariensis* palms. Copyright: GML 2012 Image by: Google Earth, Musecape for GML Image Date: May 2012 Image Number: Image Path: Image File: Thumb Nail Path: Thumb Nail File:

State Heritage Inventory

E78

Study Number Hornsby Heritage Study Stage 5

					Slage 5
	Gardens				
	28-34 Balmoral Street,	Waitara			
Address:	28-34 Balmoral Street		Planning:		Sydney
Suburb / Nearest Town:	Waitara	HISTORIC RE	Historic Region:		
Local Govt Area:	Hornsby		Parish:		
State:	NSW		County:		Cumberland
Other/Former Names: Area/Group/Complex:			Group ID:		
Aboriginal Area: Curtilage/Boundary:					
• •	Landscape	Groupu	Dorko	Cotogony	Residential
Item Type:		Group:	Parks, gardens and trees	Category:	garden
Owner:	No. 28 – Mr R. Baldry and Mrs	s C.A. Baldry	ý		
	No. 28A – Mr D.L. Harvey and Mrs A.L. Harvey				
	No. 30 – Mr R.P. Perera and M	Mrs N.P. Per	rera		
	No. 30A – Mr C.C.S. Tam and	Mrs V.V. Ta	am		
	No. 32 – Mr C.J. Passfield and Mrs J.A. Passfield				
	No. 34 – Mr M.A. Harris				
Admin Codes:		Code 2:		Code 3:	
Current Use:	Residential				
Former Uses:					
Assessed	Local	Endorsed		Local	
Significance:	Significance: 26 Balmoral Street - It is considered that the property no longer has the aesthetic				
Statement of Significance:	and representative values for which it was listed.				
	28A Balmoral Street - It is considered that the property no longer has the				
	aesthetic and representative values for which it was listed.				
	30A Balmoral Street - It is considered that the property no longer has the aesthetic and representative values for which it was listed.				
	32 Balmoral Street - This gard				aesthetic or
	representative values that war			0	
	34 Balmoral Street - It is consi		•		he aesthetic
	and representative values for	which it was	listed.		
Historical Notes or Provenance:					

Provenance:

State Heritage Inventory

E78

Study Number

	State Heritage Inventory		Hornsby Heritage Study Stage 5
Item Name	: Gardens		
Location	: 28-34 Balmoral Street,	Waitara	
Themes:	National Theme	State Theme	Local Theme:
			Landscape modification
Designer:			
Maker / Builder:			
Year Started:		Year Completed:	Circa:
Physical Description:	in the 1993 Hornsby Heritage a intact. Since then the lot appear at rear (7 Park Lane). The gold been retained but have been s camellias, <i>Abelia x grandiflora</i> house appears fairly intact exter front windows. The possibly or as does the timber paling side 28 Balmoral Street - One of a in the 1993 Hornsby Heritage intact. No.28 was described a Since then the lot has been su although the original side drive have been retained. The origin a hedge, at least one golden of the chimney has been remove has been painted. 30 Balmoral Street - One of a in the 1993 Hornsby Heritage a intact. Since then the lot has b site and a new house on the re- with a rendered masonry and a landscaping has been remove 32 Balmoral Street - one of a Heritage Study as at that time intact. Since then the lot has b the time of inspection. The from recent inappropriate acorn top	a row of gardens d Study as having c ars to have been s den cypress trees supplemented by e , <i>Murraya panicula</i> ernally but has having fence to the Park a row of gardens d Study as having c s "best conserved bdivided and a ne e of two concrete s hal front boundary cypress has been r d from the house a row of gardens d Study as having c een subdivided, a ear lot. The origina timber picket type d. row of c1950/196 having characteris been subdivided, w ont garden has bee picket fence, rem ith box hedges, ne	eucalypts. Other plantings include ata, <i>Plumbago auriculata</i> . The d aluminium sun hoods added to asonry low front fence remains, Lane boundary. ating from 1950s/1960s described haracteristic elements and fairly but lacks period front fence. w house built on the rear lot, strips with turf in centre appears to plantings have been replaced by removed from the front garden, and the original face brick house ating from 1950s/1960s described haracteristic elements and fairly new 2-storey house built on the al front fence has been replaced and much of the original 0 gardens identified in the 1993 stic elements and being fairly with the land at the rear for sale at en significantly altered, with a oval of many original plantings, ew concrete side drive to rear lot

State Heritage Inventory

State Heritage Inventory

E78

Study Number Hornsby Heritage Study Stage 5

Itom Nama	Gardens		ettige e
	: 28-34 Balmoral	Street Waitara	
Location	34 Balmoral Street in the 1993 Hornsby intact. The golden of retained and supple obscures the view of 38 Balmoral Street in the 1993 Hornsby intact. The cypress	 Che of a row of gardens dating fight Heritage Study as having characteristic of the organized by other plantings creating of the house from the street. No from the house from the street. No from the row of gardens dating fight Heritage Study as having characteristic of the row have bown lifted, altering its typical growth 	eristic elements and fairly riginal row have been a dense screen which at fence. rom 1950s/1960s described eristic elements and fairly e been retained but one has
Physical Condition:		ross properties but canopies of cyp Detailed analysis of condition requir	
Modification Dates:	additions 2011, DA and additions 2009,	- Construction certificate for reside subdivision of one lot into two 2009 Subdivision certificate for subdivisi Subdivision construction certificate	, DA residential alterations on of one lot into two –
Recommended Management:	Include mature cypr	ess pines at 34 Balmoral Street on	Significant Tree Register.
Management:	Remove from LEP S	Schedule.	
Further Comments:	treatments character by subdivision and	f these gardens was as a group wit eristic of a particular period. This va removal of plants in some cases. 26 emnant plantings consistent with ot	llue has been lost / eroded 6 Balmoral Avenue was
Criteria a)			
Criteria b)			
Criteria c)			
Criteria d)			
Criteria e)			
Criteria f)			
Criteria g)			
Integrity / Intactness:	• •	ess of original gardens has been re visions and lack of maintenance	educed or lost over the
References:	Author	Title	Year
State Heritage Inventory Date: 19/03/2013	Ful	Report with Images	Page 3

Hornsby Heritage Inventory

State Heritage Inventory

Study Number Hornsby Heritage Study

Stage 5

Item Name: Gardens Location: 28-34 Balmoral Street, Waitara

Studies:	Author	Title	Number		Year		
	Perumal Murphy Wu Pty Ltd	Hornsby Shire Heritage Study	L10		1993		
Parcels:	Parcel Code	Lot Number		Section	Plan Code	Plan Number	
		Lot 1-2			DP	1102086	
		Lot 30-31			DP	1064660	
		Lot C			DP	388844	
		Lot 2			DP	542749	
Latitude:		Longitude:					
Location validity:		Spatial Accuracy:					
Map Name:		Map Scale:					
AMG Zone:		Easting:		Northing:			
Listings:	Name:	Title:		Number:	Date:		
	Local Environmental Plan Heritage Study	Hornsby S Heritage S (1993)			22.07.94		
Zoning:	Residential A (Low Density) under the HSLEP 1994						
Owner's Name:	No. 28 – Mr R. Baldry and Mrs C.A. Baldry No. 28A – Mr D.L. Harvey and Mrs A.L. Harvey No. 30 – Mr R.P. Perera and Mrs N.P. Perera No. 30A – Mr C.C.S. Tam and Mrs V.V. Tam						
	No. 32 – Mr C.J. Pa	32 – Mr C.J. Passfield and Mrs J.A. Passfield					
	No 34 – Mr M.A. Ha	arris					
Form Completed By:	Godden Mackay Logan Heritage Consultants (GML)						
Date Form Completed:	December 2012						
State Heritage Inventory Full Report with Images Page 4							

Hornsby Heritage Inventory

State Heritage Inventory

Study Number Hornsby Heritage Study Stage 5

Item Name: Gardens

Location: 28-34 Balmoral Street, Waitara

Information Sources:

Data Entry:

Date First 1993 Entered: (Hornsby Shire Heritage Study)

Date 2012 (GML) Updated: Status: Basic

Images:



26 Balmoral Street, Waitara

Caption: Aerial photo of 26 Balmoral Street. Copyright: Google Earth, GML 2012 Image by: Google Earth, GML 2012 Image Date: May 2012 Image Number: Image Path: Image File: Thumb Nail Path: Thumb Nail File:

E78

Hornsby Heritage Inventory

State Heritage Inventory

Study Number Hornsby Heritage Study Stage 5

Item Name: Gardens Location: 28-34 Balmoral Street, Waitara



Caption: Front yard of 26 Balmoral Street. Copyright: Musecape for GML Image by: Musecape for GML Image Date: July 2012 Image Number: Image Path: Image File: Thumb Nail Path: Thumb Nail File:

E78

Hornsby Heritage Inventory

State Heritage Inventory

Study Number Hornsby Heritage Study Stage 5

Item Name: Gardens

Location: 28-34 Balmoral Street, Waitara



28 Balmoral Street, Waitara

Caption: Air photo of 28 Balmoral Street showing rear garden subdivided off to create 28A. Copyright: Google Earth, GML, 2012 Image by: Google Earth, GML, 2012 Image Date: May 2012 Image Number: Image Path: Image File: Thumb Nail Path: Thumb Nail File:

E78

Hornsby Heritage Inventory

State Heritage Inventory

Study Number Hornsby Heritage Study Stage 5

Item Name: Gardens Location: 28-34 Balmoral Street, Waitara



Caption: 28 Balmoral Street, Waitara, showing concrete strip and turf side drive to 28A, two remnant golden cypress trees. Since 1992 many front garden plants have been removed, hedge planted and house painted and chimney removed.

Copyright: Musecape for GML, 2012 Image by: Musecape for GML, 2012 Image Date: July 2012 Image Number: Image Path: Image File: Thumb Nail Path: Thumb Nail File:

E78

Hornsby Heritage Inventory

State Heritage Inventory

Study Number Hornsby Heritage Study Stage 5

Item Name: Gardens

Location: 28-34 Balmoral Street, Waitara



Caption: Air photo of 30 Balmoral Street, Waitara (marked with 'A" in red dot) showing rear garden subdivided off to create 30A with new house. Front garden has been altered with new driveway to No.30 and garden has lost significant.

Copyright: Google Earth, GML 2012 Image by: Google Earth, GML 2012 Image Date: May 2012 Image Number: Image Path: Image File: Thumb Nail Path: Thumb Nail File:

E78

Hornsby Heritage Inventory

State Heritage Inventory

Study Number Hornsby Heritage Study Stage 5

Item Name: Gardens Location: 28-34 Balmoral Street, Waitara



Caption: 30 Balmoral Street showing new two storey house with double garage and new drive, new plantings to front garden. Copyright: Musecape for GML, 2012 Image by: Musecape for GML, 2012 Image Date: July 2012 Image Number: Image Path: Image File: Thumb Nail Path: Thumb Nail File:

Hornsby Heritage Inventory

State Heritage Inventory

Study Number Hornsby Heritage Study Stage 5

Item Name: Gardens

Location: 28-34 Balmoral Street, Waitara



Caption: Air photo of 32 Balmoral Street (Source: Google Earth). Since this image was captured the rear garden has been subdivided from the house lot, a new concrete side drive has been installed and a substantial addition to the rear of the house has been built, including double garage with side entry. Copyright: Google Earth, 2012 GML Image by: Google Earth, 2012 GML Image Date: May 2012 Image Number: Image Path: Image File: Thumb Nail Path:

Thumb Nail File:

E78

Hornsby Heritage Inventory

State Heritage Inventory

Study Number Hornsby Heritage Study Stage 5

Item Name: Gardens Location: 28-34 Balmoral Street, Waitara



Caption: 32 Balmoral Street, Waitara, showing acorn top timber picket fence, an inappropriate style for the architecture and period of the house.

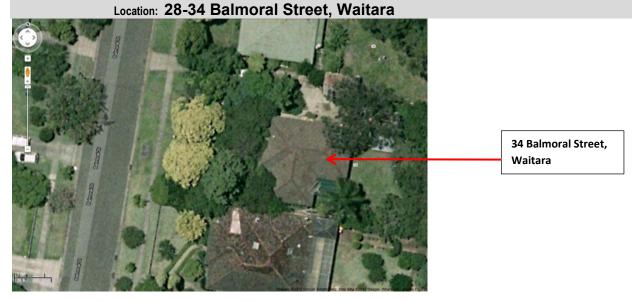
Copyright: Musecape for GML, 2012 Image by: Musecape for GML, 2012 Image Date: July 2012 Image Number: Image Path: Image File: Thumb Nail Path: Thumb Nail File:

Hornsby Heritage Inventory

State Heritage Inventory

Study Number Hornsby Heritage Study Stage 5

Item Name: Gardens



Caption: Air photo of 34 Balmoral Street, Waitara showing dense planting in front garden which now obscures the view of the house from the street.

Copyright: Google Earth, GML, 2012 Image by: Google Earth, GML, 2012 Image Date: May 2012 Image Number: Image Path: Image File: Thumb Nail Path: Thumb Nail File:

E78

Hornsby Heritage Inventory

State Heritage Inventory

Study Number Hornsby Heritage Study Stage 5

Item Name: Gardens Location: 28-34 Balmoral Street, Waitara



Caption: 34 Balmoral Street, Waitara showing mature golden cypresses and other plantings. Copyright: Musecape for GML, 2012 Image by: Musecape for GML, 2012 Image Date: May 2012 Image Number: Image Path: Image File: Thumb Nail Path: Thumb Nail File:

Appendix H

Hornsby Heritage Study Review Stage 5 Report Bibliography

Hornsby Shire Heritage Review Stage 5: Bibliography

A :Historic Research

The main documentary sources consulted in the research for this study are listed below.

Hornsby Local Studies Library

Miscellaneous photographs, early maps and plans (including subdivision plans) articles and newspaper cuttings, Development Application (DA) and Building Application (BA) approvals including heritage Impact Assessments and Environmental Assessments, Council Rate Books provided by Neil Chippendale Local Studies Librarian on individual sites.

Mitchell Library, State Library of New South Wales

Sub division plans – Hornsby

One line catalogue, Manuscripts Oral History and Pictures catalogue

Notes and photographs provided by owners

NSW Department of Lands

Various dealings including: Old System Titles, Primary Applications, Certificates of Title

Deposited Plans, Crown Plans and Parish Maps, 1943 aerial photographs

Oral Interview

Oral interview with Ralph Hawkins

Sydney Water

Historic Plans

Trove

Newspapers & Photographs

Books

Barker H 1989, *Houses of the Hornsby* Shire *Vol 1 The Large Houses 1886-1926*, Hornsby Shire Historical Society, Hornsby

Barker H 1989, *Houses of the Hornsby* Shire *Vol 2 1880-1933*, Hornsby Shire Historical Society, Hornsby

Hawkins R (unpublished) 2012, Timber Getting in the Blue Gum High Forest: The Forgotten History of Sydney's North Shore

Hornsby Historical Society Research Committee 1980, *Pioneers of the Hornsby Shire, 1788-1906: a history*, Library of Australia History, Sydney.

Rowland J, Epping

Existing Heritage Reports

Hornsby Shire Heritage Review Stages 2,3 & 4

Perumal Murphy Wu 1993, Hornsby Shire Heritage Study, Surry Hills.

Oakhill College CMP

St Albans Anglican Church Epping, Heritage Assessment

1549 Singleton Road, Singleton's Mill, Heritage Impact Statement

B: Building Analysis

Apperley, Richard, Irving, Robert & Reynolds, Peter 1989, *A Pictorial Guide to Identifying Australian Architecture: Styles and Terms from 1788 to the Present*, Angus and Robertson, Sydney.

Australia ICOMOS 1999, *The Australia ICOMOS Charter for Places of Cultural Significance ("The Burra Charter")*, Australia ICOMOS, Canberra.

Betteridge, C 1986, "Federation Gardens", in Heritage Council of NSW, 1986, Conservation of Federation Houses – papers relating to one day seminars arranged by the Heritage Council of NSW, 1981-1986 (with plant lists etc), available online at http://www.heritage.nsw.gov.au/06 subnav 06.htm

Boyd, N, Hill, J, O'Reilly, G. & Robertson, S (eds), 2008, *Inter-war Housing Styles in NSW*, The Art Deco Society of NSW Inc., Sydney

Butler, G, 1997, The Californian Bungalow in Australia, Lothian

Cuffley, P 1993, Australian Houses of the 20s and 30s, Five Mile Press, Sydney

Cuffley, P 1993, Australian Houses of the 40s and 50s, Five Mile Press, Sydney

Edquist, H 2007, *Pioneers of Modernism – the Arts & Crafts Movement in Australia*, Melbourne University Press, Melbourne

Evans, lan (www.oldhouses.com.au)

Freestone, Robert, 2010, Urban Nation - Australia's Planning Heritage, CSIRO Publishing, Canberra

Howells, T and Nicholson, M 1993, *Towards the dawn: federation architecture in Australia, 1890-1915*, Hale & Iremonger, Sydney

Jahn, Graham 1997, Sydney Architecture, The Watermark Press, Sydney.

Kaplan, Wendy et al. 1989, Encyclopaedia of Arts and Crafts, Doubleday, Sydney et al.

Moore, R, Burke, S, & Joyce, R 1989, Australian Cottages, Lansdowne Press, Sydney.

National Trust of Australia (NSW), 1997, Inter-war Housing – the Middle Class Dream, Sydney

NSW Heritage Office and Department of Urban Affairs & Planning (DUAP), 1996, *Heritage Curtilages*, Sydney

NSW Heritage Office and Department of Urban Affairs and Planning, (1996 and subsequent updates), *NSW Heritage Manual*.

Pearson, Michael and Sullivan, Sharon 1995, *Looking After Heritage Places*, Melbourne University Press, Melbourne

Peterson, R (ed.), Fences & Gates – a guide to identification, conservation and restoration of historic fences & gates c.1840-1925, Technical Bulletin 8.1, National Trust of Australia (Victoria), 1988

Raworth, B. for the National Trust of Australia (Victoria), 1991, *Our Inter-war Houses – how to recognise, restore and extend houses of the 1920s and 1930s*, National Trust of Australia (Victoria)

Stapleton, I & M 1997, *Australian House Styles*, Sydney, Flannel Flower Press, Mullumbimby, NSW.

Tinniswood, Adrian 1999, The Arts & Crafts House, Mitchell Beazley, London.

What House is That? online - <u>http://www.dpcd.vic.gov.au/heritage/heritage-places-and-objects/What-house-is-that</u> (print version also available).

C: Garden Research

Adams, Steven 1987, The Arts & Crafts Movement, New Burlington Books, London.

Aitken, R 2010, *The Garden of Ideas – Four Centuries of Australian Style*, Miegunyah Press / University of Melbourne Press, Carlton

Aitken, R. & Looker, M. (eds), 2002, *The Oxford Companion to Australian Gardens*, Oxford University Press and the Australian Garden History Society

Apperley, Richard, Irving, Robert & Reynolds, Peter 1989, *A Pictorial Guide to Identifying Australian Architecture: Styles and Terms from 1788 to the Present*, Angus and Robertson, Sydney.

Attenbrow, Val 2010, Sydney's Aboriginal Past: Investigating the archaeological and historical records, UNSW Press, Sydney.

Australian Gallery Directors' Council & Tanner, H., 1979, *Converting the Wilderness – the Art of Gardening in Colonial Australia* (catalogue of a national travelling exhibition, 1979-80), Langridge Press, Sydney

Australian Garden History, journal of the Australian Garden History Society, Melbourne, 1981-9; 1990+ Index online at <u>www.gardenhistorysociety.org.au</u>

Australian Heritage Commission nd, Our Aboriginal Heritage, AHC, Canberra.

Australian Heritage Commission 2000 Overview of the Identification, Assessment and Management of Cultural Landscapes, Prepared for AHC Commission Meeting 148, 13 June 2000

Australia ICOMOS 1999, *The Australia ICOMOS Charter for Places of Cultural Significance ("The Burra Charter")*, Australia ICOMOS, Canberra.

Benson, D & Howell, J 1990, *Taken for Granted: The Bushland of Sydney and its Suburbs*. Kangaroo Press in association with Royal Botanic Gardens Sydney, Sydney.

Betteridge, C 1986, "Federation Gardens", in Heritage Council of NSW, 1986, Conservation of Federation Houses – papers relating to one day seminars arranged by the Heritage Council of NSW, 1981-1986 (with plant lists etc), available online at http://www.heritage.nsw.gov.au/06 subnav 06.htm

Bitner, Richard L (2007), *Conifers for Gardens: An Illustrated Encyclopaedia*, The Timber Press, Portland, Oregon.

Bonyhady, T (2000), The Colonial Earth, Melbourne University Press, Melbourne.

Boyd, N, Hill, J, O'Reilly, G. & Robertson, S (eds), 2008, *Inter-war Housing Styles in NSW*, The Art Deco Society of NSW Inc., Sydney

Butler, G, 1997, The Californian Bungalow in Australia, Lothian

Chapman, G A & Murphy, C L 1989, *Soil Landscapes of the Sydney 1:100 000 Sheet*, Soil Conservation Service of NSW, Sydney.

Cuffley, P 1993, Australian Houses of the 20s and 30s, Five Mile Press, Sydney

Cuffley, P 1993, Australian Houses of the 40s and 50s, Five Mile Press, Sydney

Edquist, H 2007, *Pioneers of Modernism – the Arts & Crafts Movement in Australia*, Melbourne University Press, Melbourne

Evans, Ian (<u>www.oldhouses.com.au</u>)

Evans, I 1995, The Federation house: a restoration guide, Flannel Flower Press, Sydney

Fairley, Alan & Moore, Philip 2010, *Native Plants of the Sydney Region: From Newcastle to Nowra and west to the Dividing Range*, 3rd edition, Jacana Books / Allen & Unwin, Sydney.

Freestone, Robert, 2010, Urban Nation - Australia's Planning Heritage, CSIRO Publishing, Canberra

Harden, Gwen J 1991, Flora of New South Wales, Volume 2, UNSW Press, Sydney.

Harrison, Richmond E 1967, *Handbook of Trees and Shrubs for the Southern Hemisphere*, 4th edition, A H & A W Reed, Wellington, NZ et al.

Hinkson, Melinda 2010, *Aboriginal Sydney: A Guide to Important Places of the Past and Present*, 2nd ed., Aboriginal Studies Press, Canberra.

Historic Houses Trust of NSW (based on Morris, C., Broadbent, J. & Rodd, A., *Colonial Plants Database*, a searchable electronic database on plant introduction/availability dates in NSW from NSW records, at http://collection.hht.net.au/firsthht/searchColonialPlants.jsp (www.hht.net.au / Research / Colonial Plants Database

Hitchmough, J D 1994, Urban Landscape Management, Inkata Press, Sydney

Howells, T and Nicholson, M 1993, *Towards the dawn: Federation architecture in Australia, 1890-1915*, Hale & Iremonger, Sydney

ICOMOS International Scientific Committee on Cultural Landscapes – see <u>www.icomos.org/landscapes</u> - guidelines re types of cultural landscapes, identification, assessment and management

Jahn, Graham 1997, Sydney Architecture, The Watermark Press, Sydney.

Jones, P., for the National Trust of Australia (Victoria), 1982, *Planting, c1850-1900 - a guide to the restoration, conservation and rehabilitation of early style Australian gardens and man-made landscapes*, ACNT technical bulletin 4.1, Melbourne

Kaplan, Wendy et al. 1989, Encyclopaedia of Arts and Crafts, Doubleday, Sydney et al.

Kerr, <u>James Semple</u>, 'A brief account of the development of fencing in Australia during the 19th *century*', 1st presented to the ASHA conference, 1980, 1st published Vol.14#1 3/1984 in Birmingham, J. & Bairstow, D., *Papers in Australian Historical Archaeology*

Krüssmann, Gerd 1985, Manual of Cultivated Conifers, Timber Press, Portland, Oregon.

Lennon, J 2001 "Identifying and assessing cultural landscapes: Australian practice in a global context" in Cotter, Boyd and Gardiner (2001) *Heritage Landscapes: Understanding place and communities*, Southern Cross University Press, Lismore, pp 11-24

Mayne-Wilson, W 2001 "Understanding and Managing Cultural Landscapes", Australia, unpublished

Mills, Colin, 2010, *Hortus Camdenensis*, illustrated database of plants grown in the garden of and sold by the nursery at Camden Park, c1820-70, <u>www.hortuscamden.com</u>

Moore, R, Burke, S, & Joyce, R 1989, Australian Cottages, Lansdowne Press, Sydney.

National Trust of Australia (NSW), 1997, Interwar Housing – the Middle Class Dream, Sydney

National Trust of Australia (NSW) Parks & Gardens Conservation Committee, 2003, *Interwar Gardens – a guide to the history, conservation and management of gardens of 1915-1940*, National Trust of Australia (NSW) & Arthur Yates & Co., Sydney

http://www.nsw.nationaltrust.org.au/shop/index.htm#books

NSW Heritage Office and Department of Urban Affairs & Planning (DUAP), 1996, *Heritage Curtilages*, Sydney

Nottle, T 1984, *The cottage garden revived, attitudes & plants essential for nineteenth century gardens*, Kangaroo Press, Sydney

NSW Heritage Office and Department of Urban Affairs and Planning, (1996 and subsequent updates), *NSW Heritage Manual*.

Pearson, Michael and Sullivan, Sharon 1995, *Looking After Heritage Places*, Melbourne University Press, Melbourne

Pellow, Belinda J, Henwood, Murray J & Carolin, Roger C 2009, *Flora of the Sydney Region*, 5th edition, Sydney University Press, Sydney.

Peterson, R (ed.), *Fences & Gates – a guide to identification, conservation and restoration of historic fences & gates* c.1840-1925, Technical Bulletin 8.1, National Trust of Australia (Victoria), 1988

Phillips, Roger 1978, Trees in Britain, Europe and North America, London, Pan Books.

Ramsay, J. for the Australian Heritage Commission, 1991, *How to record the National Estate values of gardens*, AGPS, Canberra

Ramsay, J. for the Australian Heritage Commission, 1991, *Parks, Gardens & Special Trees – a classification and assessment method for the Register of the National Estate*, Technical Publication No. 2, AGPS, Canberra

Rowell, Raymond 1996, Ornamental Conifers for Australian Gardens, UNSW Press, Sydney.

Raworth, B. for the National Trust of Australia (Victoria), 1991, *Our Inter-war Houses – how to recognise, restore and extend houses of the 1920s and 1930s*, National Trust of Australia (Victoria)

Rodd, Tony 1996, *The Ultimate Book of Trees & Shrubs for Australian Gardens*, Random House, Sydney.

Salmon, John T 2000, *The Trees in New Zealand: Exotic Trees: The Conifers*, Reed Books, Auckland.

Spencer, Roger 1995, *Horticultural Flora of South-Eastern Australia Volume 1: The Identification of Garden and Cultivated Plants: Ferns, Conifers and Their Allies*, UNSW Press, Sydney.

Spencer, Roger 1997, Horticultural Flora of South-Eastern Australia Volume 2: The Identification of Garden and Cultivated Plants: Flowering Plants: Dicotyledons Part 1. UNSW Press, Sydney.

Spencer, Roger 2002, *Horticultural Flora of South-Eastern Australia Volume 3: The Identification of Garden and Cultivated Plants: Flowering Plants: Dicotyledons Part 2.* UNSW Press, Sydney.

Spencer, Roger 2002, *Horticultural Flora of South-Eastern Australia Volume 4: The Identification of Garden and Cultivated Plants: Flowering Plants: Dicotyledons Part 3.* UNSW Press, Sydney.

Spencer, Roger 2005, *Horticultural Flora of South-Eastern Australia Volume 5: The Identification of Garden and Cultivated Plants: Flowering Plants: Monocotyledons*. UNSW Press, Sydney.

Spencer, Roger (1995), *Horticultural Flora of South-Eastern Australia: The Identification of Garden and Cultivated Plants, Volume 1: Ferns, Conifers & Their Allies.* Sydney, UNSW Press.

Spencer, Roger (2002), *Horticultural Flora of South-Eastern Australia: The Identification of Garden and Cultivated Plants, Volume 3: Flowering Plants Dicotyledons Part 2.* Sydney, UNSW Press.

Staff of the L H Bailey Hortorium, Cornell University (1976), *Hortus Third: A Concise Dictionary of Plants Cultivated in the United States and Canada*, New York, Macmillan.

Stapleton, I & M 1997, *Australian House Styles*, Sydney, Flannel Flower Press, Mullumbimby, NSW.

Stapleton, Ian, 'Picket Fences' and 'Iron Palisade Fences' in Stapleton, I & M., 1997, *How to restore the Old Aussie House,* Flannel Flower Press, Sydney, 108-111 (useful drawings of styles by era, including fence details);

Tanner, H. & Begg. J., 1976, The Great Gardens of Australia, Macmillan, Melbourne

Tinniswood, Adrian 1999, The Arts & Crafts House, Mitchell Beazley, London.

Walker 2001, "Heritage in a Changing Landscape" in Cotter, Boyd and Gardiner (2001) *Heritage Landscapes: Understanding place and communities*, Southern Cross University Press, Lismore, pp. 33-40.

What House is That? online - <u>http://www.dpcd.vic.gov.au/heritage/heritage-places-and-objects/What-house-is-that</u> (print version also available).

Whitehead, G., Australian Garden History Society, 2001, *Planting the Nation*, Bloomings Books, Hawthorn