E41

Hornsby Heritage Inventory

State Heritage Inventory

Study Number Hornsby Heritage Study Stage 5

Item Name: Garden

Location: 136 Beecroft Road, Beecroft

Image:



Caption: Aerial photo of 136 Beecroft Road, Beecroft below 'A' in red dot, showing new drive to rear subdivision lot where house was under construction on 136B at time of this image. Copyright: Google Earth, GML 2012 Image by: Google Earth, Musecape for GML 2012 Image Date: July 2012 Image Number: Image Path: Image File: Thumb Nail Path: Thumb Nail File:

E41

Hornsby Heritage Inventory

State Heritage Inventory

Study Number Hornsby Heritage Study Stage 5

Item Name: Garden Location: 136 Beecroft Road, Beecroft



Caption: Vehicle entrance to 136 Beecroft Road, showing recent concrete drive, metal gates and multistemmed Brush Box at left. Copyright: GML 2012 Image by: Musecape for GML 2012 Image Date: July 2012 Image Number: Image Path: Image File: Thumb Nail Path: Thumb Nail File:

E41

Hornsby Heritage Inventory

State Heritage Inventory

Study Number Hornsby Heritage Study Stage 5

Item Name: Garden Location: 136 Beecroft Road, Beecroft



Caption: View across Beecroft Road to 136 showing size of Norfolk Island Pine in front garden. Copyright: GML 2012 Image by: Musecape for GML 2012 Image Date: July 2012 Image Number: Image Path: Image File: Thumb Nail Path: Thumb Nail File:

State Heritage Inventory

E42

Item Name:	Gardens				-
Location:	2-4 Boronia Avenue, B	eecroft			
Address:	2-4 Boronia Avenue		Planning:	_	
Suburb / Nearest Town:	Beecroft		Historic R	egion:	Sydney
Local Govt Area:	Hornsby		Parish:		
State: Other/Former Names:	NSW		County:		Cumberland
Area/Group/Complex:			Group ID:		
Aboriginal Area:					
Curtilage/Boundary:					
Item Type:	Landscape	Group:	Parks,	Category:	Residential
			gardens and trees		garden
Owner:	No. 2 – Mrs J. Cooper				
	No. 4 – Mrs B.L. Taylor				
Admin Codes:		Code 2:		Code 3:	
Current Use:	Residential				
Former Uses:					
Assessed	Local	Endorsed	-	Local	
Significance:	1 1 <i>(</i> 1 (¹ · · · · · ·	Significa			
Statement of Significance:	Local aesthetic significance enhance the setting of the				
Significance.	indigenous trees in road rese	-		scape genera	ally. Noninani
Historical Notes or Provenance:					
Themes:	National Theme	State The	eme	Local Then	ne:
				The natural	landscape
				Landscape	modification
Designer:				·	
Maker / Builder:					
Year Started:		Year		Circa:	
		Complete	ed:	1930s/50s	

State Heritage Inventory

E42

Study Number Hornsby Heritage Study Stage 5

Location: 2-4 Boronia Avenue, Beecroft

Front gardens to pair of cottages from c1930s (No.4) and c1950s (No.2) with **Physical Description:** mature ornamental trees including Quercus robur (English Oak) (c12m, two in each garden), Ulmus parvifolia (Chinese Elm) (c13m, both sides of gate to No.2) and shrubbery including azaleas and camellias. No.2 has capped paling fence to Kirkham Street boundary and a non-original fence (though maybe a copy of the original) of timber framed panels with wire mesh. There are recent brick gate posts with white-painted wrought iron gates. No.4 'Copley' has Agapanthus sp. along front boundary, with no fence, and a cypress tree near the southeast corner. There are impressive street trees on the wide nature strip on the eastern side of Boronia Avenue, including remnant Angophora costata (Smooth-barked Apple), Eucalyptus sp. (a stringybark) and Syncarpia glomulifera (Turpentine). There is a lopped specimen of Turpentine on the nature strip at the corner near No.2. Physical Condition: At the time of inspection the deciduous trees had lost their leaves and the condition of the canopies could not be assessed. It has been assumed that the tree is still in good health. This can only be confirmed by an arborist assessment when the trees are in leaf. Fine lawn at No.4 recorded in 1992 appears to have gone. Modification Dates: BA for alterations and additions and construction of a freestanding garage 1998 DA and construction certificate for fence 1998 Tree application 2008 Recommended Management: Retain on LEP Schedule Management:

Further Comments:

Criteria a)	
Criteria b)	
Criteria c)	Local aesthetic significance derived from the mature ornamental trees which enhance the setting of the cottages and the streetscape generally. Remnant indigenous trees in road reserve also significant.
Criteria d)	
Criteria e)	
Criteria f)	
Criteria g)	
State Heritage Inventory	

S

State Heritage Inventory

E42

Item Name:	Gardens				U	
Location:	2-4 Boronia	Avenue, B	eecroft			
Integrity / Intactness:		No.2 appears to have a new fence since last Heritage Study. Gardens have altered since last Heritage Study but retain significant elements.				
References:	Author	Title		Yea	r	
Studies:	Author	Title	Number	Yea	r	
	Perumal Murphy Wu Pty Ltd	Hornsby Shire Heritage Study	L337	1993	3	
Parcels:	Parcel Code	Lot Number	Section	Plan C	ode Plan Number	
		Lot 1		DP	360108	
		Lot 2		DP	360108	
Latitude:		Longitude:				
Location validity:		Spatial Accuracy:				
Map Name:		Map Scale:				
AMG Zone:		Easting:		Northin	ng:	
Listings:	Name:	Title:	Number:	Da	te:	
	Local Environmental Plan Heritage Study	Hornsby Shire Heritage Study (1993)		22.	.06.01	
Zoning:	Residential AS	(Low Density -	- Sensitive L	ands) under the H	ISLEP 1994	
Owner's Name:	No. 2 – Mrs J. (Cooper				
	No. 4 – Mrs B.L	Taylor				
Form Completed By:	Godden Macka	y Logan Herita	ige Consulta	ints (GML)		
Date Form Completed:	October 2012					
Information Sources:						
Data Entry:	Date First Entered:	2001	Date Updated:	2012 (GML)	Status: Basic	

E42

Hornsby Heritage Inventory

State Heritage Inventory

Study Number Hornsby Heritage Study Stage 5

Item Name: Gardens

Location: 2-4 Boronia Avenue, Beecroft

Images:



Caption: Aerial photo showing 2 and 4 (Marked by 'A' in red dot) Boronia Avenue, Beecroft showing dense canopies of ornamental trees in front gardens and remnant indigenous trees on nature strip on northern side of street.

Copyright: GML 2012 Image by: Google Earth, Musecape for GML 2012 Image Date: July 2012 Image Number: Image Path: Image File: Thumb Nail Path: Thumb Nail File:

E42

Hornsby Heritage Inventory

State Heritage Inventory

Study Number Hornsby Heritage Study Stage 5

Item Name: Gardens

Location: 2-4 Boronia Avenue, Beecroft



Caption: View of corner of Boronia Avenue (left) and Kirkham Street, with No.4 (left) and No.2 (right). Copyright: GML 2012 Image by: Musecape for GML 2012 Image Date: July 2012 Image Number: Image Path: Image File: Thumb Nail Path: Thumb Nail File:



Hornsby Heritage Inventory

State Heritage Inventory

Study Number Hornsby Heritage Study Stage 5

<text>

Caption: Lopped specimen of Turpentine on corner and deciduous exotic trees in front gardens of 2 and 4 Boronia Avenue. Copyright: GML 2012 Image by: Musecape for GML 2012 Image Date: July 2012 Image Number: Image Path: Image File: Thumb Nail Path: Thumb Nail File:

State Heritage Inventory Date: 19/03/2013

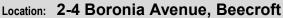
E42

Hornsby Heritage Inventory

State Heritage Inventory

Study Number Hornsby Heritage Study Stage 5

Item Name: Gardens





Caption: View of 2 Boronia Ave from Kirkham Street boundary. Fence in foreground is not original. Copyright: GML 2012 Image by: Musecape for GML 2012 Image Date: July 2012 Image Number: Image Path: Image File: Thumb Nail Path: Thumb Nail File:



E42

State Heritage Inventory

Study Number Hornsby Heritage Study Stage 5



Caption: 4 Boronia Avenue showing deciduous exotic trees in front garden and cypress beside house. Copyright: GML 2012 Image by: Musecape for GML 2012 Image Date: July 2012 Image Number: Image Path: Image File: Thumb Nail Path: Thumb Nail File:

State Heritage Inventory

E43

Item Name:	Garden						
Location	149 Copeland Roa	d, Beecr	oft				
Address:	149 Copeland Road		Plann	•			
Suburb / Nearest Town:	Beecroft		Histor	ic Region:	Sydney		
Local Govt Area:	Hornsby		Parish	ו:			
State:	NSW		Count	y:	Cumberland		
Other/Former Names:			-				
Area/Group/Complex: Aboriginal Area: Curtilage/Boundary:			Group) ID:			
Item Type:	Landscape	Group:	Parks, gardens and trees	Category:	Residential garden		
Owner:	Mr M.R. McGlynn and M	Mr M.R. McGlynn and Mrs D. McGlynn					
Admin Codes:		Cod	e 2:	Code 3	3:		
Current Use:	Residential						
Former Uses:							
Assessed Significance:	Local	-	orsed lificance:	Local			
Statement of Significance:	Garden retaining plantin Local aesthetic significa	•			•		
Historical Notes or Provenance:	Some of the older matur early landscaping.	e plantings	s appear to be	contemporary	with the house or		
Themes:	National Theme	State	e Theme	Local	Theme:		
				Horticu	Iture		
				Landso	ape modification		
Designer:							
Maker / Builder:							
Year Started:		Year Com	ipleted:	Circa: 1920s	Early		

Stage 5

Hornsby Heritage Inventory

State Heritage Inventory

				Slaye 5	
Item Name:	Garden				
Location:	149 Copeland	d Road, Bee	ecroft		
Physical Description:	Front garden of unusual late Federation period house with side flagstone drive, shrubberies with mass plantings of azaleas and other shrubs. Large mature multi-stemmed camphor laurel to east of drive and large specimen of <i>Schinus areira</i> (Pepper Tree) near southeast corner of garden. Other plants include <i>Camellia</i> sp., <i>Acer</i> sp. (maple) and <i>Rhapis excelsa</i> palm. Recent front fence of painted masonry dwarf wall and posts with panels of timber 'acorn pattern' pickets.				
Physical Condition:	Recent front fend	ce is an inappro	opriate design for the p	period of the house.	
Modification Dates:	BA for alterations	s and additions	5 1997		
	DA and construc carport and work		for demolition of existi	ng garage and erection of a	
	Tree application	2011			
Recommended Management:	Manage to retain arched structure		significant features. I e.	nvestigate house and	
Management:		Retain Garden on LEP schedule. Defer investigation of house and arched structure to Heritage Study Review Stage 6.			
Further Comments:					
Criteria a)					
Criteria b)					
Criteria c)	Local aesthetic significance and positive contribution to streetscape.				
Criteria d)		5	•	,	
Criteria e)					
Criteria f)					
Criteria g)					
Integrity / Intactness:	New front fence since last Heritage Study but garden retains significant elements.				
References:	Author	Title		Year	
Studies:	Author	Title	Number	Year	
	Perumal Murphy Wu Pty Ltd	Hornsby Shire Heritage Study		1993	

State Heritage Inventory

E43

Item Name:	Garden					
Location:	149 Copela	149 Copeland Road, Beecroft				
Parcels:	Parcel Code	Lot Number	Section	Plan Code	Plan Number	
		Lot 1		DP	12464	
Latitude:		Longitude:				
Location validity:		Spatial Accuracy:				
Map Name:		Map Scale:				
AMG Zone:		Easting:		Northing:		
Listings:	Name:	Title:	Number:	Date:		
	Local Environmental Plan Heritage Study	Hornsby Shire Heritage Study (1993)	L138	22.07.9	4	
Zoning:	Residential AS	(Low Density -	Sensitive Lan	ds) under the HSLEF	P 1994.	
Owner's Name:	Mr M.R. McGly	/nn and Mrs D. N	/IcGlynn			
Form Completed By:	Godden Macka	ay Logan Heritag	ge Consultant	s (GML)		
Date Form Completed:	July 2012					
Information Sources:						
Data Entry:	Date First Entered:	1993 (Hornsby Shire Heritage Study)	Date Updated:	2012 (GML) St	atus: Basic	

Hornsby Heritage Inventory

State Heritage Inventory

Study Number Hornsby Heritage Study Stage 5

Item Name: Garden Location: 149 Copeland Road, Beecroft

Images:



Caption: Aerial photo of Copeland Road East showing No.149 above 'A' in red dot. Copyright: Google Earth GML 2012 Image by: Google Earth, Musecape for GML 2012 Image Date: July 2012 Image Number: Image Path: Image File: Thumb Nail Path: Thumb Nail File:

E43

Hornsby Heritage Inventory

State Heritage Inventory

Study Number Hornsby Heritage Study Stage 5

Item Name: Garden

Location: 149 Copeland Road, Beecroft



Caption: Street boundary of 149 Copeland Road East showing recent fence of masonry dwarf wall and piers with panels of timber pickets and large trees in front garden.

Copyright: GML 2012 Image by: Musecape for GML 2012 Image Date: July 2012 Image Number: Image Path: Image File: Thumb Nail Path: Thumb Nail File:

E43

Hornsby Heritage Inventory

State Heritage Inventory

Study Number Hornsby Heritage Study Stage 5

Item Name: Garden

Location: 149 Copeland Road, Beecroft



Caption: View across Copeland Road East to No.149 showing vehicle drive to side garage, recent front fence and house with unusual arched entry to front porch.

Copyright: GML 2012 Image by: Musecape for GML 2012 Image Date: July 2012 Image Number: Image Path: Image File: Thumb Nail Path: Thumb Nail File:

E43

Hornsby Heritage Inventory

State Heritage Inventory

Study Number Hornsby Heritage Study Stage 5

Item Name: Garden

Location: 149 Copeland Road, Beecroft



Caption: Flagstone tyre strips with grassed centre to drive, dense shrubbery of massed azaleas and arched structure in front of entrance porch. Copyright: GML 2012 Image by: Musecape for GML Image Date: July 2012 Image Number: Image Path: Image File: Thumb Nail Path: Thumb Nail File:

State Heritage Inventory

E44

	Opendar				Oldge U
Item Name					
Location		Beecrof			
Address: Suburb / Nearest	156A Copeland Road Beecroft		Planning: Historic Re	eaion:	Sydney
Town:				0	, ,
Local Govt Area: State:	Hornsby NSW		Parish:		Cumberland
Other/ Former	INSTR		County:		Cumpenanu
Names:			_		
Area/Group/ Complex:			Group ID:		
Aboriginal Area:					
Curtilage/Boundary:					
Item Type:	Landscape	Group:	Parks, gardens and trees	Category:	Residential garden
Owner:	Mr A.G. Watman and Mr I.H.	Congdon			
Admin Codes:		Code 2:		Code 3:	
Current Use:	Residential				
Former Uses:					
Assessed Significance:	Local	Endorseo Significa	-	Local	
Statement of Significance:	Garden with fine front fence a aesthetic significance at a loc streetscape.	•		•	•
Historical Notes or Provenance:	Front fence and some mature construction of the house.	plantings a	ppear to be co	ontemporary v	vith the
Themes:	National Theme	State The	eme	Local Then	ne:
				Horticulture	
				Landscape	modification
Designer:					
Maker / Builder:					
Year Started:		Year Complete	ed:	Circa: 1920s	
Physical Description:	Garden to c1920s house with recycled from another site, wi <i>Syagrus romanzoffianum</i> (Co	th elegant s	teel gates and	mature plant	ings of tall
State Heritage Inventory		h 1			Deve
Date: 19/03/2013	Full Report wit	n Images			Page 1

State Heritage Inventory

E44

Item Name	Garden				ett.ge e
Location	a: 156A Copeland	Road, Beec	roft		
Physical Condition:					
Modification Dates:	DA for consolidation	of two allotment	s into one and	l boundary adjusti	ment 2001
	Tree application – un	ider assessmen	t		
Recommended	Manage so as to reta		e significant fe	atures.	
Management:	Investigate origin of f				
Management:	Retain on LEP sched	lule.			
Further Comments:					
Criteria a)					
Criteria b)					
Criteria c)	Garden with fine fron	•		ornamental plantir	ngs with
	aesthetic significance	e at a local level			
Criteria d)					
Criteria e)					
Criteria f)					
Criteria g)					
Integrity / Intactness:	Garden has altered s including front fence				elements
References:	Author	Title		Year	
				loui	
Studies:	Author	Title Num	nber	Year	
	Perumal Murphy Wu Pty Ltd	Hornsby Shire Heritage Study	L98	1993	
Parcels:	Parcel Code	Lot Number	Section	Plan Code	Plan Number
		Lot 14		DP	604271
Latitude:		Longitude:			
Location validity:		Spatial Accuracy:			
Map Name:		Map Scale:			
State Heritage Inventory					

SHI N	umber
-------	-------

State Heritage Inventory

E44

	: Garden				-	
Location	n: 156A Co	opeland Ro	ad, Beecrof	t		
AMG Zone:	Easting: Northing:					
Listings:	Name:	Tit	le: N	umber:	Date:	
	Local Environmer Heritage Str	ntal Plan Sh udy He	rnsby ire ritage udy (1993)		22.07.94	
Zoning:	Residential	AS (Low Den	sity – Sensitive	Lands) under th	e HSLEP 1994	
Owner's Name:	Mr A.G. Wa	Itman and Mr	.H. Congdon			
Form Completed By:	Godden Ma	Godden Mackay Logan Heritage Consultants (GML)				
Date Form Completed:	July 2012					
Information Sources:						
Data Entry:	Date First Entered:	1993 (Horns Shire Heritaç Study)	•	2012 (GML) :	Status: Basic	

E44

Hornsby Heritage Inventory

State Heritage Inventory

Study Number Hornsby Heritage Study Stage 5

Item Name: Garden

Location: 156A Copeland Road, Beecroft

Image:



Caption: Aerial photo of 156A Copeland Road East (centre), Beecroft showing dense plantings around house.

Copyright: Google Earth GML 2012 Image by: Google Earth, Musecape for GML 2012 Image Date: July 2012 Image Number: Image Path: Image File: Thumb Nail Path: Thumb Nail File:

Hornsby Heritage Inventory

State Heritage Inventory

Study Number Hornsby Heritage Study Stage 5

Item Name: Garden

Location: 156A Copeland Road, Beecroft



Caption: Part of boundary of 156A Copeland Road showing stone fence and plantings in front garden. Copyright: GML 2012 Image by: Musecape for GML 2012 Image Date: July 2012 Image Number: Image Path: Image File: Thumb Nail Path: Thumb Nail File:

Hornsby Heritage Inventory

State Heritage Inventory

Study Number Hornsby Heritage Study Stage 5

<text><text>

Caption: Front boundary of 156A Copeland Road East, showing jacaranda and other landscape elements Copyright: GML 2012 Image by: Musecape for GML 2012 Image Date: July 2012 Image Number: Image Path: Image File: Thumb Nail Path: Thumb Nail File:



Hornsby Heritage Inventory

State Heritage Inventory

Study Number Hornsby Heritage Study Stage 5



Caption: Vehicle entry to 156A Copeland Road East showing elegant gate posts and gates, Copyright: GML 2012 Image by: Musecape for GML 2012 Image Date: July 2012 Image Number: Image Path: Image File: Thumb Nail Path: Thumb Nail File:

E44

Hornsby Heritage Inventory

State Heritage Inventory

Study Number Hornsby Heritage Study Stage 5

Item Name: Garden

Location: 156A Copeland Road, Beecroft



Caption: Detail of front fence which previous Heritage Study assumed may have been recycled from a historic building. Fact that moulding on higher centre section does not align with that on fence capping supports this theory.

Copyright: GML 2012 Image by: Musecape for GML Image Date: July 2012 Image Number: Image Path: Image File: Thumb Nail Path: Thumb Nail File:

State Heritage Inventory

E45

Study Number Hornsby Heritage Study Stage 5

Item Name: Garden

Item Name:	Garden				
Location:	15 Kirkham Street, E	Beecroft	(6 Parker C	lose)	
Address:	6 Parker Close		Planni	•	_
Suburb / Nearest Town:	Beecroft			c Region:	Sydney
Local Govt Area:	Hornsby		Parish		
State:	NSW		County	/:	Cumberland
Other/Former Names: Area/Group/Complex:			Group	ID.	
Aboriginal Area:			Group	טו.	
Curtilage/Boundary:					
	Landscape	•	D .	•	
Item Type:	Lanuscape	Group:	Parks, gardens and trees	Category:	Residential garden
Owner:	Mrs B.N. Bell				
Admin Codes:		Cod	e 2:	Code 3	3:
Current Use:	Residential				
Former Uses:					
Assessed	Local	-	orsed	Local	
Significance:		•	ificance:	, , , , , , ,	
Statement of	Although the garden has				•
Significance:	owner, not remnant Indige originally recommended for	•		,	
	charm associated with its		•		
	aesthetic and association		•		
Historical Notes or	Garden associated with a	cottage bi	uilt c1947/48 ar	nd occupied f	or many years by
Provenance:	keen local gardener the la	ate Mary D	uigan and purc	hased in 198	8 by the current
	owner who enlarged the h			•	-
	Bells' after the family surr property was believed to I	,	•		
	Life Member of the Beech				•
	Garden History Society. S				d many rare and
	unusual plants and also p				
Themes:	National Theme	State	e Theme	Local	Theme:
				Horticu	lture
				The na	tural landscape
				Landso	ape modification
Designer:					

State Heritage Inventory

E45

Study Number Hornsby Heritage Study Stage 5

Item Name: Garden

Location: 15 Kirkham Street, Beecroft (6 Parker Close)

Maker / Builder:

Year Started:		Year Completed:	Circa: 1947-48
Physical Description:	Mary Duigan developed the and also planted a number of Study inspection had grown cut down to stumps about 8 regenerated. There are two s the northwest corner of the g of <i>Nyssa sylvatica</i> (Black Tu <i>biloba</i> (Maidenhair Tree) at t These two trees provide strik foliage respectively. A tall co northeast corner of the lot. A unusual plants were remove maintained the original lands tropical plantings. Species in <i>palmatum</i> (? Nishiki cultivar) Palm), <i>Strelitzia reginae</i> (Bin <i>aestivum</i> (Snowflake), <i>Crass</i> (jonquils). When Parker Closs side of the property, its origin eliminated and the property of	of eucalypts, which by the ti quite tall. The majority of the metres high with Council a specimens of <i>Corymbia ma</i> garden. Major trees now in pelo) overhanging the front the rear of the house near the king seasonal colour with re- clumnar specimen of <i>Pinus</i> of from the garden but the of scape style which is a mix of aclude <i>Ficus carica</i> (Edible (a Japanese Maple), <i>Rhap</i> d-of-Paradise Flower), <i>Poly</i> <i>sula argentea</i> (Jade Plant) se, a short cul-de-sac, was nal vehicular access from K	me of the 1992 Heritage hese eucalypts have been pproval but have not aculata (Spotted Gum) in the garden are a specimen t of the house and a <i>Ginkgo</i> he western boundary. ed and yellow autumn sp. is prominent in the hany of the rare and current owner has of cottage garden and sub- Fig), <i>Prunus</i> cultivars, <i>Acer</i> <i>bis excelsa</i> (Lady Rhapis <i>ygala</i> sp., <i>Leucojum</i> and <i>Narcissus</i> cultivars created on the eastern firkham Street was
Physical Condition:	After Mary Duigan's death m from the garden but the curro which is a mix of cottage gar	ent owner has maintained t	he original landscape style
Modification Dates:	BA for alterations and addition	ons to existing garage 1998	5
Pacammandad	Tree application – to remove mature Eucalypt from left of Manage in order to retain an	dwelling 2002	
Recommended Management:	manage in order to retain an		
Management:	Retain on LEP schedule.		
Further Comments:			
Criteria a)			
Criteria b)	The garden retains consider local plantswoman, the late l		associated with its creator,
State Heritage Inventory			

State Heritage Inventory

E45

<i>ii</i> N	Cardon				Stage 5
	Garden 15 Kirkham S	Street Beec	roft (6 Parker	Close)	
Criteria c)		ains considerab	•	is locally significant	for its
Criteria d)					
Criteria e)					
Criteria f)					
Criteria g)					
Integrity / Intactness:		•	ings maintain orig ner owner's death	jinal landscape style	but some
References:	Author	Title		Year	
Studies:	Author	Title	Number	Year	
	Perumal Murphy Wu	Hornsby Shire Heritage Study	L351	1993	
Parcels:	Parcel Code	Lot Number	Section	Plan Code	Plan Number
		Lot 1		DP	357713
Latitude:		Longitude:			
Location validity:		Spatial Accuracy:			
Map Name:		Map Scale:			
AMG Zone:		Easting:		Northing:	
Listings:	Name:	Title:	Number:	Date:	
	Local Environmental Plan Heritage Study	Hornsby Shire Heritage Study (1993)		22.07.94	
Zoning:	Residential AS	(Low Density –	Sensitive Lands)	under the HSLEP 1	994.
Owner's Name:	Mrs B.N. Bell				
Form Completed By:	Godden Macka	y Logan Herita	ge Consultants (C	GML)	
Date Form Completed:	July 2012				
State Heritage Inventory Date: 19/03/2013 This repor	t was produced using the Heritage	Full Report with In Database Software provided b	-	artment of Planning.	Page 3

Hornsby Heritage Inventory

State Heritage Inventory

Study Number Hornsby Heritage Study Stage 5

Item Name: Garden

Location: 15 Kirkham Street, Beecroft (6 Parker Close)

Date

Information Sources:

Data Entry:

Date First 1993 Entered: (Hornsby Shire Heritage Study)

2012 (GML) Updated:

Status: Basic

E45

Hornsby Heritage Inventory

State Heritage Inventory

Study Number Hornsby Heritage Study Stage 5

Item Name: Garden

Location: 15 Kirkham Street, Beecroft (6 Parker Close)

Image:



Caption: Aerial photo of 15 Kirkham Street / 6 Parker Close Beecroft (house marked with 'A' in red dot) showing dense planting in front and side garden Copyright: Google Earth, GML 2012 Image by: Google Earth, Musecape for GML 2012 Image Date: July 2012 Image Number: Image Path: Image File: Thumb Nail Path: Thumb Nail File:

Hornsby Heritage Inventory

E45

State Heritage Inventory

Study Number Hornsby Heritage Study Stage 5

Item Name: Garden

Location: 15 Kirkham Street, Beecroft (6 Parker Close)



Caption: View to garden from northeast showing original vehicle entrance which was closed off when Parker Close (at left) was created. Yellow blossom is Acacia sp, with tall mature Pinus sp. to its left Copyright: GML 2012 Image by: Musecape for GML 2012 Image Date: July 2012 Image Number: Image Path: Image File: Thumb Nail Path: Thumb Nail File:

State Heritage Inventory

E46

Study Number Hornsby Heritage Study Stage 5

	0				Slaye 5
	Garden				
	25 Wongala Crescent,	Beecroft			
Address: Suburb / Nearest Town:	25 Wongala Crescent Beecroft		Planning: Historic Reg	nion	Sydney
Local Govt Area:	Hornsby		Parish:	gion.	Gyuney
State:	NSW		County:		Cumberland
Other/Former Names:					
Area/Group/Complex:			Group ID:		
Aboriginal Area:					
Curtilage/Boundary:	Entire lot.				
Item Type:	Landscape	Group:	Parks, gardens and trees	Category:	Residential garden
Owner:	Airwish Pty Ltd				
Admin Codes:		Code 2:		Code 3:	
Current Use:	Professional consulting				
Former Uses:	Residential				
Assessed Significance:	Local	Endorsed Significan	ce:	Local	
Statement of Significance:	Surviving period front fence, curvilinear brick path and plantings typical of the Federation period, including a large specimen <i>of Camellia sasanqua</i> . Local historical and aesthetic significance as representative of a particular garden style. The house, although probably altered internally, complements the garden.				
Historical Notes or Provenance:					
Themes:	National Theme	State Ther	ne	Local Them	ie:
	Developing local, regional and		nt – cultural	Horticulture	
	national economies / and Developing Australia's cultural life	landscape Endeavour		Landscape r	nodification
Designer:					
Maker / Builder:					
Year Started:		Year		Circa: 1910	
Physical Description:	Completed: tion: Front garden of Federation house now adapted for new use as professional consulting rooms for doctor, accountants and a lawyer. Fine probably original style front fence on brick dwarf wall with timber posts, bottom rail and two top rails and steel wire mesh panels. Curvilinear brick path to front porch. Plantings include cypress beside pedestrian entrance, camellias, <i>Abelia</i> x grandiflora, variegated <i>Euonymus</i> sp., <i>Murraya paniculata</i> ,				
State Heritage Inventory Date: 19/03/2013	Full Report with	-	nch NSW/Dopartment of Pl	opping	Page 1

This report was produced using the Heritage Database Software provided by the Heritage Branch, NSW Department of Planning.

State Heritage Inventory

E46

Study Number Hornsby Heritage Study Stage 5

Item Name	e: Garden				
Locatio	n: 25 Wongala				
	s <i>asanqua</i> (8-10n English Oak stre	n) beside the driv et tree and a larg tructure (probabl	ve at the south-ea ge Jacaranda on t y recent) over the	a large specimen of <i>C</i> stern corner of the hou he adjoining boundary vehicle drive at the we	se. There is an to the south. A
Physical Condition:	Generally good.				
Modification Dates:	Tree application	for remove Africa	an Olive and one	Christmas Bush at fron	t boundary 2002
Recommended Management:	-	and conserve fr	ont fence, curvilin nal fabric of house	ear brick path and gard	den plantings.
Management:	Retain on LEP so	chedule.			
Further Comments:					
Criteria a)					
Criteria b)					
Criteria c)	period, including and aesthetic sig	a large, magnific	cent specimen of	and plantings typical of Camellia sasanqua. Lo articular garden style. T the garden.	cal historical
Criteria d)					
Criteria e)					
Criteria f)					
Criteria g)					
Integrity / Intactness:	Front fence and intactness.	many trees and s	shrubs surviving ir	n the garden suggest re	elatively high
References:	Author	Title		Year	
Studies:	Author	Title	Number	Year	
	Perumal Murphy Wu Pty Ltd	Hornsby Shire Heritage Study	L159	1993	
Parcels:	Parcel Code	Lot Number	Section	Plan Code	Plan Number
		Lot 1		DP	133462
		Lot 2		DP	133462
Latitude:		Longitude:			
State Heritage Inventory Date: 19/03/2013	nort was produced using the Herita	Full Report with	-	Department of Classics	Page 2

This report was produced using the Heritage Database Software provided by the Heritage Branch, NSW Department of Planning.

E46

Study Number Hornsby Heritage Study Stage 5

State Heritage Inventory

rd o

Item Name	e: Garden				
Location	n: 25 Wongala	a Crescent,	Beecroft		
Location validity:		Spatial Accuracy:			
Map Name:		Map Scale:			
AMG Zone:		Easting:		No	rthing:
Listings:	Name:	Title:	Number:		Date:
	Local Environmental Plan Heritage Study	Hornsby Shire Heritage Study (1993)			22.07.94
Zoning:	Residential C (M	edium/High Der	sity) under th	e HSLEP 1994.	
Owner's Name:	Airwish Pty Ltd				
Form Completed By:	Godden Mackay	Logan Heritage	Consultants	(GML)	
Date Form Completed:	December 2012				
Information Sources:					
Data Entry:	Date First Entered:	1994	Date Updated:	2012 (GML)	Status: Basic

E46

Hornsby Heritage Inventory

State Heritage Inventory

Study Number Hornsby Heritage Study Stage 5

Item Name: Garden

Location: 25 Wongala Crescent, Beecroft

Images:



Caption: 25 Wongala Crescent, Beecroft marked by 'A' in red dot, showing relationship of property to Northern Railway Line (far right). Copyright: Chris Betteridge, Musecape for GML, 2012 Image by: Chris Betteridge, Musecape for GML, 2012 Image Date: April 2012 Image Number: Image Path: Image File:

Thumb Nail Path: Thumb Nail File:

Hornsby Heritage Inventory

State Heritage Inventory

Study Number Hornsby Heritage Study Stage 5

Item Name: Garden Location: 25 Wongala Crescent, Beecroft



Caption: 25 Wongala Crescent viewed from opposite side of street, showing roof and chimneys of the house, front boundary fence and dense plantings in front garden. Copyright: Chris Betteridge, Musecape for GML, 2012 Image by: Chris Betteridge, Musecape for GML, 2012 Image Date: April 2012 Image Number: Image Path: Image File: Thumb Nail Path: Thumb Nail File:

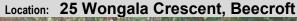
E46

Hornsby Heritage Inventory

State Heritage Inventory

Study Number Hornsby Heritage Study Stage 5

Item Name: Garden





Caption: Fine timber post and wire mesh panel front fence on bullnose brick dwarf wall. Copyright: Chris Betteridge, Musecape for GML, 2012 Image by: Chris Betteridge, Musecape for GML, 2012 Image Date: April 2012 Image Number: Image Path: Image File: Thumb Nail Path: Thumb Nail File:

Hornsby Heritage Inventory

State Heritage Inventory

Study Number Hornsby Heritage Study Stage 5




Caption: View from pedestrian entry to front verandah of house showing typical curvilinear path, lawn areas and garden beds along front of house and inside fence. Copyright: Chris Betteridge, Musecape for GML, 2012 Image by: Chris Betteridge, Musecape for GML, 2012 Image Date: April 2012 Image Number: Image Path: Image File: Thumb Nail Path: Thumb Nail File:

E46

State Heritage Inventory

Study Number Hornsby Heritage Study Stage 5



Caption: Brick path probably not original but curvilinear form and garden beds with brick edging are typical features of Federation gardens. Wrought iron feature at right is part of a lamp standard with a doctor's surgery red light. Copyright: Chris Betteridge, Musecape for GML, 2012 Image by: Chris Betteridge, Musecape for GML, 2012 Image Date: April 2012 Image Number: Image Path: Image File: Thumb Nail Path: Thumb Nail File:

Hornsby Heritage Inventory

State Heritage Inventory

Study Number Hornsby Heritage Study Stage 5

Item Name: Garden Location: 25 Wongala Crescent, Beecroft



Caption: View into garden from northern side showing mature camellias. Copyright: Chris Betteridge, Musecape for GML, 2012 Image by: Chris Betteridge, Musecape for GML, 2012 Image Date: April 2012 Image Number: Image Path: Image File: Thumb Nail Path: Thumb Nail File:



Hornsby Heritage Inventory

State Heritage Inventory

Study Number Hornsby Heritage Study Stage 5

Item Name: Garden



Caption: View along drive towards rear of property showing large specimen of Camellia sasanqua at south-eastern corner of house and timber carport structure at rear. Brick dwarf wall is probably original.

Copyright: Chris Betteridge, Musecape for GML, 2012 Image by: Chris Betteridge, Musecape for GML, 2012 Image Date: April 2012 Image Number: Image Path: Image File: Thumb Nail Path: Thumb Nail File:

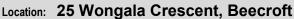
E46

Hornsby Heritage Inventory

State Heritage Inventory

Study Number Hornsby Heritage Study Stage 5

Item Name: Garden





Caption: Camellia sasanqua flower Copyright: Chris Betteridge, Musecape for GML, 2012 Image by: Chris Betteridge, Musecape for GML, 2012 Image Date: April 2012 Image Number: Image Path: Image File: **Thumb Nail Path:** Thumb Nail File:

Но	ory		SHI Number E47		
	Hornsby	^{Study Number} Heritage Stage 5			
Item Name	Garden				
Location	2-4 Hillcrest Road, Be	erowra			
Address: Suburb / Nearest Town: Local Govt Area: State: Other/Former Names: Area/Group/Complex:	2-4 Hillcrest Road Berowra Hornsby NSW		Planning: Historic Reg Parish: County: Group ID:	ion:	Sydney Cumberland
Aboriginal Area: Curtilage/Boundary:					
Item Type:	Landscape	Group:	Parks, gardens and trees	Category:	Residential garden
Owner:	Estate of the late Mr P.G. Hore				
Admin Codes:		Code 2:		Code 3:	
Current Use:	Residential				
Former Uses:					
Assessed Significance:	Local		Significance:	Local	
Statement of Significance:	A remarkably intact house and of the 1950s, with local historica apparently largely intact from th	al, aesthetic	and technical/res	search values.	The interior is
Historical Notes or Provenance:	The garden was developed by	the current o	wner's father fro	m the 1950s.	
Themes:	National Theme	State The	me	Local Them	ne:
				Horticulture	
				The natural	landscape
				Landscape	modification
Designer:					
Maker / Builder:					
Year Started:		Year Complete	d:	Circa : 1950	S
Physical Description:	House and Garden Single-storey brick house with t corner of Hillcrest Road and Ba Public School, with vehicle drive house. House, built c1949 for t and out, including garden struct southeast corner of house and	llaclava Roa e along sout he late Geot tures such a	d, Berowra, adja hern side and ex ff Hore, retains m s timber arbour c	cent to ground tensive lawn ir nany original fe over vehicle en	s of Berowra n front of eatures inside ttry, pergola at
State Heritage Inventory Date: 19/03/2013	Full Report wi	ith Images			Page 1

This report was produced using the Heritage Database Software provided by the Heritage Branch, NSW Department of Planning.

State Heritage Inventory

E47

Study Number Hornsby Heritage Study Stage 5

Item Name: Garden

Location: 2-4 Hillcrest Road, Berowra

Location	post and rail fence. Trees and shrubs along front boundary include a large specimen of
	Pinus radiata (Radiata Pine, Monterey Pine) at northwest corner, Pittosporum undulatum
	(Sweet Pittosporum), Ochna serrulata (Mickey Mouse plant), Cotoneaster sp.,
	Stenocarpus sinuatus (Queensland Firewheel tree), Yucca sp., Brachychiton acerifolius
	(Illawarra Flame Tree). There is a timber arbour over the vehicle entry with purple
	flowered Bougainvillea glabra over it, and a large specimen of Syzygium sp. beside drive
	entry. Along the southern boundary, plantings include Jasminum mesneyi (Winter
	Jasmine), Cotoneaster sp., Syzygium sp., variegated form of Arundo donax (Giant Reed)
	and a large specimen of Cedrus deodara (Deodar) which overhangs the single garage
	located towards the southeast corner of the lot. Specimens in this part of the garden
	include Archontophoenix cunninghamiana (Bangalow Palm), Solandra maxima (Honolulu
	Lily), <i>Macadamia</i> sp. and a specimen of <i>Sorbus aucuparia</i> (Rowan tree) at rear of
	garage/laundry. Towards the southeast corner of the lot is a small area of lawn with an
	unusual 'windmill' original rotary clothes hoist branded "Artee" by RT, Box Hill, Victoria.
	There is a large specimen of <i>Camellia sasanqua</i> next to the hoist and a specimen of <i>Brachychiton acerifolius</i> (Illawarra Flame Tree) with diseased leaves in the southeast
	corner. There is a particularly beautiful pink Camellia japonica near the rear door to the
	house. Plantings along the rear boundary include <i>Hibiscus rosa-sinensis</i> and <i>Fraxinus</i> sp.
	(Ash Tree). Beside the front verandah on the northern side of the house is a particularly
	fine specimen of Acer palmatum (Japanese Maple) and a cypress. Surviving on the
	verandah are original 'butterfly chairs' (without their original canvas covers). Plantings
	along the northern boundary include a large specimen of Liquidambar styraciflua
	(Liquidambar, Sweet Gum), Pittosporum undulatum (Sweet Pittosporum), Cotoneaster
	sp. and Arundo donax. Specimens on the front lawn include Cedrus deodara (Deodar),
	Jacaranda mimosifolia (Jacaranda), Hibiscus rosa-sinensis, Agave attenuata, Ulmus sp.
	(an elm) and a cultivar of Malus sylvestris (Crab apple).
Physical Condition:	Timber garden structures in need of repair. Some plants require formative and remedial surgery.
Modification Dates:	
Recommended	Retain garden layout and plantings and manage in accordance with best horticultural
Management:	practice. Retain and conserve rare rotary clothes hoist. House and interior require further
	investigation. Recommend archival recording of garden.
Management:	Retain Garden on LEP schedule. Refer to investigation of house and interior in Heritage Study Review Stage 6.
Further Comments:	Note: The house and garden are currently maintained by caretakers pending the return to
r untiler ooniments.	Australia in October 2012 of the former owner's daughter Julie Court-Turner who lives in Oregon, USA.
Criteria a)	
Criteria b)	
Criteria c)	A remarkably intact house and garden representing architectural and horticultural styles
State Heritage Inventory Date: 19/03/2013	Full Report with Images Page 2
2410. 10/00/2010	

State Heritage Inventory

E47

	: Garden							
Location	n: 2-4 Hillcre of the 1950s, w		•		and techn	ical/ros	earch values	
Criteria d)	01 the 13003, w		cai mstoncai, c					
Criteria e)								
Criteria f)								
Criteria g)	A remarkably ir	taat l	house and gar	don ronr	oconting a	rohitoo	tural and bartia	ultural styles
Gillena gj	of the 1950s, w		Ŷ	•	•			ultural styles
Integrity / Intactness:	Remarkably inter	act.						
References:	Author		Title				Year	
Studies:	Author		Title	Numb			Year	
Studies:					er			
	Perumal Murph Wu Pty Ltd	ıy	Hornsby Shire Heritage Study	L182			1993	
Parcels:	Parcel Code		Lot Number		Section	PI	an Code	Plan Number
			Lot B			DF	כ	373120
Latitude:			Longitude:					
Location validity:			Spatial Accu	racy:				
Map Name:			Map Scale:					
AMG Zone:			Easting:			No	orthing:	
Listings:	Name:		Title:		Number:		Date:	
	Local Environmental Plan Heritage Study		Hornsby Shire Heritage Stuc (1993)				22.7.94	
Zoning:	Residential A (I	_ow D	Density) under	the HSL	EP 1994			
Owner's Name:	Mr P.G. Hore							
Form Completed By:	Godden Macka	y Log	gan					
Date Form Completed:	July 2012							
Information Sources:								
Data Entry:	Date First Entered:	1994		Date Jpdated:		(GML)	Statu	s: Basic

E47

Hornsby Heritage Inventory

State Heritage Inventory

Study Number Hornsby Heritage Study Stage 5

Item Name: Garden

Location: 2-4 Hillcrest Road, Berowra

Images:



Caption: Front boundary showing timber post and 4 rail fence and timber arbour over vehicle entry. Copyright: GML 2012 Image by: Musecape for GML Image Date: July 2012 Image Number: Image Path: Image File: Thumb Nail Path: Thumb Nail File:

Hornsby Heritage Inventory

State Heritage Inventory

Study Number Hornsby Heritage Study Stage 5



Caption: Front lawn with specimen plantings. Copyright: GML 2012 Image by: Musecape for GML Image Date: July 2012 Image Number: Image Path: Image File: Thumb Nail Path: Thumb Nail File:

Hornsby Heritage Inventory

State Heritage Inventory

Study Number Hornsby Heritage Study Stage 5



Caption: Southeast corner of garden showing unusual rotary clothes hoist. Copyright: GML 2012 Image by: Musecape for GML Image Date: July 2012 Image Number: Image Path: Image File: Thumb Nail Path: Thumb Nail File:



Hornsby Heritage Inventory

State Heritage Inventory

Study Number Hornsby Heritage Study Stage 5

<text>


Caption: Detail of winding mechanism of clothes hoist. Copyright: GML 2012 Image by: Musecape for GML Image Date: July 2012 Image Number: Image Path: Image File: Thumb Nail Path: Thumb Nail File:

E47

Hornsby Heritage Inventory

State Heritage Inventory

Study Number Hornsby Heritage Study Stage 5



Caption: Details of label of 'Artee' clothes hoist. Copyright: GML 2012 Image by: Musecape for GML Image Date: July 2012 Image Number: Image Path: Image File: Thumb Nail Path: Thumb Nail File:

E47

Hornsby Heritage Inventory

State Heritage Inventory

Study Number Hornsby Heritage Study Stage 5

Item Name: Garden Location: 2-4 Hillcrest Road, Berowra




Caption: Specimens in lawn including fine Japanese Maple at left. Copyright: GML 2012 Image by: Musecape for GML Image Date: July 2012 Image Number: Image Path: Image File: Thumb Nail Path: Thumb Nail File:



Hornsby Heritage Inventory

State Heritage Inventory

Study Number Hornsby Heritage Study Stage 5



Caption: Front verandah of house with wrought iron balustrade and window grilles. Copyright: GML 2012 Image by: Musecape for GML Image Date: July 2012 Image Number: Image Path: Image File: Thumb Nail Path: Thumb Nail File:

Hornsby Heritage Inventory

State Heritage Inventory

Study Number Hornsby Heritage Study Stage 5


<text>

Caption: Sandstone seat on front lawn. Copyright: GML 2012 Image by: Musecape for GML Image Date: July 2012 Image Number: Image Path: Image File: Thumb Nail Path: Thumb Nail File:

Hornsby Heritage Inventory

State Heritage Inventory

Study Number Hornsby Heritage Study Stage 5



Caption: Large clump of Agave attenuata in lawn with single garage at left with specimen of Cedrus deodara beside it.

Copyright: GML 2012 Image by: Musecape for GML Image Date: July 2012 Image Number: Image Path: Image File: Thumb Nail Path: Thumb Nail File:

SHI I	Number
-------	--------

State Heritage Inventory

E48

Item Name:	Garden				J
Location:	15 Yallambee Road, Be	erowra			
Address:	15 Yallambee Road		Planning:		
Suburb / Nearest Town:	Berowra		Historic R	legion:	Sydney
Local Govt Area:	Hornsby		Parish:		
State: Other/Former Names:	NSW		County:		Cumberland
Area/Group/Complex: Aboriginal Area: Curtilage/Boundary:			Group ID:		
Item Type:	Landscape	Group:	Parks, gardens and trees	Category:	Residential garden
Owner:	Mr D.L. Liebke and Mrs B.G.	Liebke			
Admin Codes:		Code 2:		Code 3:	
Current Use:	Residential				
Former Uses:					
Assessed Significance:	Nil	Endorsed Significar		Local	
Statement of Significance:	Most of the garden, early buil appear to have beenremoved	•	-	•	
Historical Notes or Provenance:					
Themes:	National Theme	State The	me	Local Then	ne:
				Horticulture	
				The natural	landscape
				Landscape	modification
Designer:					
Maker / Builder:					
Year Started:		Year Complete	:d:	Circa: c 1940s and more recen	t

State Heritage Inventory

E48

Item Name:	Garden				
Location:	15 Yallambe	e Road, Be	rowra		
Physical Description:	dwellings erected and 24C Anemic cottage and ear There is a spect Road but this tr listing.	ed at 11 Yallam bo Road). Matu rly vernacular c imen of <i>Greville</i> ee is not consid	on, the site has been bee Road and at rea ire trees including lis ottages/shed appear ea robusta (Silky Oal dered to have sufficie	ar of 15 Yallambe ted Oak tree, Fe to have been de k) at rear of 9 Ya ent significance to	ee Road (24A deration emolished. illambee o warrant its
Physical Condition:	Site subdivided	and garden sig	inificantly modified s	ince last Heritag	e Study.
Modification Dates:	DA and constru freestanding ca		for addition of a dec	ck and constructi	on of a
	DA for resident	al alterations a	nd additions 2010.		
Recommended Management:	Investigate surv Study Review S	•	No.15 for heritage si	gnificance. Defe	r to Heritage
Management:	Remove garder	n from LEP sch	edule.		
Further Comments:					
Criteria a)					
Criteria b)					
Criteria c)					
Criteria d)					
Criteria e)					
Criteria f)					
Criteria g)					
Integrity / Intactness:	Intactness of ga	arden almost co	mpletely gone and i	ntegrity compron	nised.
References:	Author	Title		Year	
Studies:	Author	Title	Number	Year	
	Perumal Murphy Wu Pty Ltd	Hornsby Shire Stage 2 (1999	e Heritage Review 9)	1999	
Parcels:	Parcel Code	Lot Number	Section	Plan Code	Plan Number
State Heritage Inventory Date: 19/03/2013		Full Report with I	mages		Page 2

State Heritage Inventory

E48

					Stage 5
Item Name:	Garden				
Location:	15 Yallambe	e Road, Be	rowra		
		Lot 2		DP	1022539
Latitude:		Longitude:			
Location validity:		Spatial Accuracy:			
Map Name:		Map Scale:			
AMG Zone:		Easting:		No	rthing:
Listings:	Name:	Title:	Number:		Date:
	Local Environmental Plan Heritage Study	Hornsby Shire Heritage Review Stage 2 (1999)			22.06.01
Zoning:	Residential A (L	ow Density) u	nder the HSI	_EP 1994.	
Owner's Name:	Mr D.L. Liebke a	and Mrs B.G. L	_iebke		
Form Completed By:	Godden Mackay	/ Logan Herita	ge Consulta	nts (GML)	
Date Form Completed:	December 2012				
Information Sources:	Local Government (1781011)				
(spare):					
Data Entry:	Date First Entered:	2001 (Hornsby Shire Heritage Study)	Date Updated:	2012 (GML)	Status: Basic

Hornsby Heritage Inventory

State Heritage Inventory

Study Number Hornsby Heritage Study Stage 5

Item Name: Garden

Location: 15 Yallambee Road, Berowra

Images:



Caption: Aerial photo showing subject property marked by 'A' in red dot. Copyright: Google Earth for GML Image by: Google Earth, for GML Image Date: July 2012 Image Number: Image Path: Image File: Thumb Nail Path: Thumb Nail File:



Hornsby Heritage Inventory

State Heritage Inventory

Study Number Hornsby Heritage Study Stage 5

Item Name: Garden Location: 15 Yallambee Road, Berowra



Caption: New house at 11 Yallambee Road (left) with specimen of Silky Oak at rear of 9 Yallambee Road visible in background at far left. Circa 1940s house at 15 Yallambee Road requires further review to assess whether its continued listing is warranted given that its garden setting has been compromised by subdivision since 1998.

Copyright: Chris Betteridge, Musecape for GML Image by: Chris Betteridge, Musecape for GML Image Date: July 2012 Image Number: Image Path: Image File: Thumb Nail Path: Thumb Nail File:

SHI I	Number
-------	--------

State Heritage Inventory

E49

Study Number Hornsby Heritage Study Stage 5

Item Name: Garden Location: 121-123 David Road, Castle Hill Address: 121-123 David Road Planning: Suburb / Nearest Castle Hill **Historic Region:** Sydney Town: Local Govt Area: Parish: Hornsby State: NSW Cumberland County: Other/Former Names: Area/Group/Complex: Group ID: Aboriginal Area: Curtilage/Boundary: Landscape Item Type: Group: Parks, Category: Residential gardens garden and trees **Owner:** No. 121 – Mr K. Wee and Ms E.P. Tan No. 123 – Mr E.H.C. Lam and Ms E.J.K. L. Lam Admin Codes: Code 2: Code 3: Current Use: Residential Former Uses: Assessed Local Endorsed Local Significance: Significance: Remnant indigenous tree demonstrating an element of the original plant Statement of Significance: community prior to European settlement. Historical and aesthetic significance locally. Remnant of original plant community. Historical Notes or Provenance: Themes: National Theme State Theme Local Theme: Environment -The natural landscape Developing local, regional and national economies. cultural landscape Landscape modification **Designer:** Maker / Builder: Year Started: Year Circa: N/A Completed: Majestic remnant Sydney Bluegum approx.30m high on boundary of front **Physical Description:** gardens of residential properties at 121 and 123 David Road, Castle Hill. Physical Condition: Generally healthy canopy. State Heritage Inventory

State Heritage Inventory

E49

Item Name:	Garden				
Location:	121-123 Dav	id Road, Cas	stle Hill		
Modification Dates:	BA for in-groun	d pool and perg	ola 1994		
	Tree application	n 2002			
	Construction ce containing herit		rations and addi	tions (deck) to existi	ng dwelling
Recommended Management:	assessed by ar	Given that tree overhangs footpath, road and residential properties, it should be assessed by an experienced arborist to determine its condition, safe and useful life expectancy, public risk, and management recommendations.			
Management:	Remove from L	EP schedule ar	nd protect by Tre	e Preservation Orde	er.
Further Comments:	Tree should be	protected unde	r Tree Preservat	tion Order.	
Criteria a)	•	enous tree demo or to European s	•	ment of the original	plant
Criteria b)					
Criteria c)	Aesthetically si prominence.	gnificant remnai	nt indigenous tre	e of large size and v	<i>r</i> isual
Criteria d)					
Criteria e)					
Criteria f)					
Criteria g)					
Integrity / Intactness:		d in good condit y a qualified arb		<i>v</i> iew but this needs t	o be
References:	Author	Title		Year	
Studies:	Author	Title	Number	Year	
	Perumal Murphy Wu Pty Ltd	Hornsby Shire Heritage Study	L326	1993	
Parcels:	Parcel Code	Lot Number	Section	Plan Code	Plan Number
		Lot 9820		DP	785153
		Lot 9821		DP	785153
Latitude:		Longitude:			

State Heritage Inventory

E49

Study Number Hornsby Heritage Study Stage 5

Item Name: Garden

Location:	121-123 Da	vid Road, Ca	astle Hill		
Location validity:		Spatial Accuracy:			
Map Name:		Map Scale:			
AMG Zone:		Easting:		North	ing:
Listings:	Name:	Title:	Number:	D	ate:
	Local Environmenta Plan Heritage Study			22	2.07.94
Zoning:	Residential A	(Low Density) u	nder the HSI	_EP 1994.	
Owner's Name:	No. 121 – Mr	K. Wee and Ms	E.P. Tan		
	No. 123 – Mr	E.H.C. Lam and	Ms E.J.K. L.	Lam	
Form Completed By:	Godden Mack	kay Logan Herita	ige Consulta	nts (GML)	
Date Form Completed:	December 20	12			
Information Sources:					
Data Entry:	Entered:	1993 (Hornsby Shire Heritage Study)	Date Updated:	2012 (GML)	Status: Basic

Hornsby Heritage Inventory

State Heritage Inventory

Study Number Hornsby Heritage Study Stage 5

Item Name: Garden Location: 121-123 David Road, Castle Hill

Images:



Caption: Aerial photo showing large mature Sydney Blue Gum growing between 121 and 123 David Road, Castle Hill (centre).

Copyright: Google Earth for GML Image by: Google Earth for GML Image Date: July 2012 Image Number: Image Path: Image File: Thumb Nail Path: Thumb Nail File:

E49

Hornsby Heritage Inventory

State Heritage Inventory

Study Number Hornsby Heritage Study Stage 5

Item Name: Garden Location: 121-123 David Road, Castle Hill



Caption: Large specimen of Sydney Blue Gum between front boundaries of 121 and 123 David Road, Castle Hill, showing its scale when compared with a car and nearby houses.

Copyright: Chris Betteridge, Musecape for GML Image by: Chris Betteridge, Musecape for GML Image Date: July 2012 Image Number: Image Path: Image File: Thumb Nail Path: Thumb Nail File:

State Heritage Inventory

Study Number Hornsby Heritage Study Stage 5

Item Name: Garden

....

Loc	ation: 183 Beecroft Ro	ad, Chelte	nham				
Address:	183 Beecroft Road		Plann	ing:			
Suburb / Nearest Town:	Cheltenham	Cheltenham			Sydney		
Local Govt Area:	Hornsby		Parish	ו:			
State:	NSW		Count	ty:	Cumberland		
Other/Former Names:							
Area/Group/ Complex:			Group	DID:			
Aboriginal Area: Curtilage/ Boundary:							
Item Type:	Landscape	Group:	Parks, gardens and trees	Category:	Residential garden		
Owner:	Mr P.F. Kevin and Mrs I.B	. Kevin					
Admin Codes:		Code 2:		Code 3:			
Current Use:	Residential						
Former Uses:							
Assessed Significance:	Local (potential state)	Endo	orsed Signifi	icance:			
Statement of Significance:	A largely intact period garden on a prominent corner of two major thoroughfares in the area, conserving fine original or early features including curved gravel drive, twin entries with stone gate pillars and wrought iron gates, garden beds and an assemblage of trees and shrubs characteristic of late Federation and Inter-war gardens. Historical and aesthetic significance at a local and potential state level and a good representative example of a particular designed landscape style.						

Hornsby Heritage Inventory

State Heritage Inventory

E50

Study Number Hornsby Heritage Study Stage 5

Item Name: Garden

Location: 183 Beecroft Road, Cheltenham

Historical Notes or Provenance: This property lies on part of an original 6 acres grant to William Chorley in 1889.¹ Chorley, owner of Chorely & Co, Tailor and Robe Maker in George Street, Sydney, was also a successful land speculator who brought up large tracts of land in the Beecroft and Cheltenham area.² The six acres he purchased in 1889 were transferred into his wife's name, Lily Chorley, in 1900. In 1917, this land was included in a residential subdivision called 'Cheltenham' (DP9085), named after Chorely's English birthplace.³

The subject property lies on Lots 79, 80 and 81 of this subdivision which in 1920 were purchased by John Brown Surgeon of Ryde.⁴ Surgeon, a grazier and Justice of Peace, moved into a house on the opposite side of Beecroft Road in 1922.⁵ 183 Beecroft Road first appears in the Sands Directory in 1924 and John Brown Surgeon is recorded as the occupier up until the final edition of the Sands Directory in 1932. ⁶ Following his death in 1943, Surgeon's property was transferred to the Perpetual Trustee Company and was purchased by Louis Hassall, Skin and Hide Merchant, in 1945. ⁷ The Hassall family owned the property for almost 40 years. In 1981, the property was purchased by Bakst (no.31) Pty Ltd and in 1993 183 Beecroft Road was purchased by the current owners, Patrick and Irene Kevin.⁸

¹ LTO CT1003–195

¹ Beecroft and Cheltenham Historical Group 2011 'William Chorely', viewed 26 March 2013, http://www.bchg.org.au/index.php/people/individuals/a-f/56-chorley-w-xxxx

- ¹ Pioneers of Hornsby Shire 1983, Hornsby Shire Historical Society, p61
- 1 LTO CT 3086-113 and CT 2874-238
- ¹ LTO CT 3086–113 and Sands Directory 1921–1924

¹ Sands Directory 1924–1932/3

¹ SRNSW, viewed 25 March 2013 <<u>http://search.records.nsw.gov.au/items/658957</u>>

¹ LTO CT 3086–113 and CT 2874–238

Themes:	National Theme Developing local, regional and national economies / Developing Australia's cultural life	State Theme	Local Theme:	
		Environment – cultural landscape/ Creative Endeavour.	Suburban homes	
			Horticulture	
			Landscape modification	
Designer:				
Maker / Builder:				
Year Started:		Year Completed	Circa:	
		1924		

State Heritage Inventory

E50

Item Name: Garden						
Locat	tion: 183 Beeci	roft Road, Cheltenh	am			
Physical Description:	Fine large garden of a late Federation (circa 1915-1920s) house retaining many original features including two vehicle entrances with fine sandstone gate pillars and wrought iron gates, broad curved brick-edged gravel drive, extensive garden beds and ornamental plantings characteristic of the early Inter-war period. Tree species include <i>Butia capitata</i> (Wine Palm, Jelly Palm) (to 12m), <i>Schinus areira</i> (Pepper Tree), <i>Cedrus deodara</i> (Deodar) (12-15m) and a number of deciduous trees that had dropped their leaves at the time of inspection and could not be positively identified. Border plantings and island beds including a rose garden inside Beecroft Road boundary. Tall perimeter hedge of <i>Crataegus</i> species. Full-size tennis court to northwest of house with tall brick privacy wall along that part of Beecroft Road boundary with <i>Gardenia</i> species growing in planters between piers on footpath side of wall.					
Physical Condition:	Inspection from s	Inspection from street suggested physical condition of garden generally good to very good.				
Modification Dates:	1942 street corner splayed for traffic management					
Recommended Management:	Encourage management of garden to retain and conserve landscape character and significant hard and soft landscape elements. Garden layout and plantings should be recorded in detail in an archival recording.					
Management:	Retain on LEP schedule.					
Further Comments:	Owners to be congratulated for sympathetic management of a significant heritage item.					
Criteria a)	Historical significance at a local level as a largely intact period garden on a prominent corner of two major thoroughfares in the area.					
Criteria b)						
Criteria c)	The garden retains fine original or early features including curved gravel drive, twin entries with stone gate pillars and wrought iron gates, garden beds and an assemblage of trees and shrubs characteristic of late Federation and Inter-war gardens. Aesthetic significance at a local level and a good representative example of a particular designed landscape style.					
Criteria d)						
Criteria e)						
Criteria f)						
Criteria g)						
Integrity / Intactness:	Garden appears very intact and retains many original features, including entrance gates and drive, garden beds and early plantings.					
References:	Author	Title		Year		
Studies:	Author	Title	Number	Year		
	Perumal Murphy Wu Pty Ltd	Hornsby Shire Heritage Study	L150	1993		
State Heritage Inventory						

State Heritage Inventory

E50

Study Number Hornsby Heritage Study Stage 5

Item Name: Garden

Location: 183 Beecroft Road, Cheltenham									
Parcels:	Parcel Code	Lot Number	Sectio	on Plan	Code	Plan Number			
		Lot 79		DP		9085			
		Pt Lot 80		DP		9085			
		Lot 81		DP		9085			
Latitude:		Longitude:							
Location validity:		Spatial Accuracy	/:						
Map Name:		Map Scale:							
AMG Zone:		Easting: Northing:							
Listings:	Name:	Title:	Numb	er:	Date:				
	Local Environmental Plan Heritage Study	Hornsby Shire He Study (1993)	ritage		22.07.94				
Zoning:	Residential AS (Low Density – Sensitive Lands) under the HSLEP 1994.								
Owner's Name:	Mr P.F. Kevin and Mrs I.B. Kevin								
Form Completed By:	Godden Mackay Logan Heritage Consultants (GML)								
Date Form Completed:	December 2012								
Information Sources:									
Data Entry:	Date First Entered:	1993 (Hornsby Shire Heritage Study)	Date Updated:	2012 (GML)) Statu	s: Basic			

E50

Hornsby Heritage Inventory

State Heritage Inventory

Study Number Hornsby Heritage Study Stage 5

Item Name: Garden

Location: 183 Beecroft Road, Cheltenham

Images:



Caption: Aerial photo of 183 Beecroft Road, Cheltenham marked by 'A' in red dot showing large corner lot with curved original drive from corner of Beecroft Road and Cheltenham Road (this entry now disused), tennis court and extensive garden beds and ornamental tree and shrub plantings.

Copyright: Chris Betteridge, Musecape for GML

Image by: Chris Betteridge, Musecape for GML

Image Date: July 2012 Image Number:

Image Path:

Image File:

Thumb Nail Path:

Thumb Nail File:

Hornsby Heritage Inventory

State Heritage Inventory

Study Number Hornsby Heritage Study Stage 5

Item Name: Garden Location: 183 Beecroft Road, Cheltenham



Caption: View across Beecroft Road with Cheltenham Road at right, showing original vehicle entrance on corner (now disused) and specimens of *Butia capitata* palms flanking drive.

Copyright: Chris Betteridge, Musecape for GML Image by: Chris Betteridge, Musecape for GML Image Date: July 2012 Image Number: Image Path: Image File: Thumb Nail Path: Thumb Nail File:

E50

Hornsby Heritage Inventory

State Heritage Inventory

Study Number Hornsby Heritage Study Stage 5

<text>

Caption: View into garden from original vehicle entry at corner of Beecroft Road and Cheltenham Road showing fine sandstone gate posts and wrought iron gates, brick-edged gravel drive, one of palms flanking drive and *Schinus areira* (Pepper Tree) beyond.

Copyright: Chris Betteridge, Musecape for GML Image by: Chris Betteridge, Musecape for GML Image Date: July 2012 Image Number: Image Path: Image File: Thumb Nail Path: Thumb Nail File:

Hornsby Heritage Inventory

State Heritage Inventory

Study Number Hornsby Heritage Study Stage 5

<text>

Caption: View through original (now disused) vehicle entry gates to front garden showing deciduous street trees and tall hedge along street boundaries.

Hornsby Heritage Inventory

State Heritage Inventory

Study Number Hornsby Heritage Study Stage 5

Item Name: Garden Location: 183 Beecroft Road, Cheltenham



Caption: View showing Cheltenham Road boundary with vehicle entry gates at northeastern end of curved drive and large specimen of *Cedrus deodara* (Deodar) on side lawn.

E50

Hornsby Heritage Inventory

State Heritage Inventory

Study Number Hornsby Heritage Study Stage 5

Item Name: Garden Location: 183 Beecroft Road, Cheltenham



Caption: Fine entry gates to Cheltenham Road end of curved drive showing sandstone gate posts with lantern surmounts and extensive garden beds beyond with deciduous ornamental trees.

Hornsby Heritage Inventory

State Heritage Inventory

Study Number Hornsby Heritage Study Stage 5



Caption: Side lawn of garden with shrubberies beside house, deciduous trees and garden beds. Copyright: Chris Betteridge, Musecape for GML Image by: Chris Betteridge, Musecape for GML Image Date: July 2012 Image Number: Image Path: Image File: Thumb Nail Path: Thumb Nail File:

Hornsby Heritage Inventory

State Heritage Inventory

Study Number Hornsby Heritage Study Stage 5

<image>

Caption: Tall brick privacy fence along northern part of Beecroft Road boundary with pedestrian entry door. Copyright: Chris Betteridge, Musecape for GML Image by: Chris Betteridge, Musecape for GML Image Date: July 2012 Image Number: Image Path: Image File: Thumb Nail Path: Thumb Nail File:

State Heritage Inventory Date: 19/03/2013

E50

Hornsby Heritage Inventory

State Heritage Inventory

Study Number Hornsby Heritage Study Stage 5



Caption: View along Beecroft Road towards its intersection with Cheltenham Road, showing extensive boundary of 183 Beecroft Road and the property's prominence in the streetscape.

Copyright: Chris Betteridge, Musecape for GML **Image by:** Chris Betteridge, Musecape for GML

Image Date: July 2012

Image Number:

Image Path:

Image File: Thumb Nail Path:

Thumb Nail File:

³ Pioneers of Hornsby Shire 1983, Hornsby Shire Historical Society, p61

¹ LTO CT1003–195

² Beecroft and Cheltenham Historical Group 2011 'William Chorely', viewed 26 March 2013, http://www.bchg.org.au/index.php/people/individuals/a-f/56-chorley-w-xxxx

⁴ LTO CT 3086–113 and CT 2874–238

⁵ LTO CT 3086–113 and Sands Directory 1921–1924

⁶ Sands Directory 1924–1932/3

⁷ SRNSW, viewed 25 March 2013 <<u>http://search.records.nsw.gov.au/items/658957</u>>

⁸ LTO CT 3086–113 and CT 2874–238

State Heritage Inventory

E51

Study Number Hornsby Heritage Study 5

	ame: Garden ation: 22 Cheltenham Road , 22 Cheltenham Road Cheltenham Hornsby NSW	Chelten	Planning: Historic Reg	ion:	Sydney
Address: Suburb / Nearest Town: Local Govt Area:	22 Cheltenham Road Cheltenham Hornsby	Chelten	Planning: Historic Reg	ion:	Sydnev
Suburb / Nearest Town: Local Govt Area:	Cheltenham Hornsby		Historic Reg	ion:	Sydnev
Town: Local Govt Area:	Hornsby		•	ion:	Sydnev
	•		— • • •		J - J
Other/ Former			Parish: County:		Cumberland
Names: Area/Group/ Complex: Aboriginal Area:			Group ID:		
Curtilage/ Boundary:					
Item Type:	Landscape	Group:	Parks, gardens and trees	Category:	Residential garden
Owner:	Mr P.K. Stanford and Mrs H.F. Sta	nford			
Admin Codes:		Code 2:		Code 3:	
Current Use:	Residential				
Former Uses:					
Assessed Significance:	Local	Endorsed	Significance:	Local	
Statement of Significance:	Intact c1940s garden on prominent fence, timber pedestrian gate and significance.				•
Historical Notes or Provenance:	Garden layout and plantings are co	onsistent wit	n the period of c	onstruction of	the house.
Themes:	National Theme	State The	me	Local Them	
				Landscape r	nodification
Designer:					
Maker / Builder:					
Year Started:		Year Complete	d:	Circa: 1940	5
Physical Description:	Largely intact front garden of a circl include fine example of rough-cut s pedestrian gate on corner, mature hedge behind fence on The Cresce Cheltenham Road boundary includ Dendrobium speciosum (Rock Lily)	andstone bl golden cypro ent boundary le Indica Aza	ock fence with p esses flanking p /, old camellias. aleas, <i>Camellia j</i>	robably origin edestrian entr Plantings alon aponica, Abeli	al timber y, Photinia ıg the
Physical Condition: State Heritage Invento	White-painted pool fencing on The	Crescent na	ature strip for pe	destrian safety	detracts from

Date: 19/03/2013 Full Report with Images

This report was produced using the Heritage Database Software provided by the Heritage Branch, NSW Department of Planning.

State Heritage Inventory

E51

					oluge o
	Name: Garden				
Loc	ation: 22 Chelte appearance of ga	nham Road, Che ^{rden}	eltenham		
Modification Dates:		and additions 1995			
Recommended	Retain and conse	rve significance. Owne	er to consider pai	nting pool fence bla	ick or other
Management:	recessive colour.				
Management:	Retain on LEP Sc	hedule.			
Further Comments:					
Criteria a)					
Criteria b)					
Criteria c)		ficant at a local level as e features including sa f the period.		•	
Criteria d)					
Criteria e)					
Criteria f)					
Criteria g)					
Integrity / Intactness:	Garden retains ma plantings.	any original features ind	cluding boundary	/ fence, pedestrian (gate and
References:	Author	Title		Year	
Studies:	Author	Title	Number	Year	
	Perumal Murphy Wu Pty Ltd	Hornsby Shire Heritage Study	L162	1993	
Parcels:	Parcel Code	Lot Number	Section	Plan Code	Plan Number
		Lot 9		DP	18542
Latitude:		Longitude:			
Location validity:		Spatial Accuracy:			
Map Name:		Map Scale:			
AMG Zone:		Easting:		Northing:	
Listings:	Name:	Title:	Number:	Date:	
	Local Environmental Plan Heritage Study	Hornsby Shire Heritage Study (1993)		22.07.94	
Zoning:	Residential AS (Lo	ow Density – Sensitive	Lands) under the	e HSLEP 1994.	
State Heritage Invent Date: 19/03/2013	tory	Full Report with Ima	ages		Page 2

State Heritage Inventory

E51

					Oldge 0
Item	Name: Garder	ı			
Lo	cation: 22 Che	Itenham Road	l, Cheltenl	ham	
Owner's Name:	Mr P.K. Stanf	ord and Mrs H.F. St	anford		
Form Completed By:	Godden Mack	ay Logan Heritage	Consultants (C	GML)	
Date Form Completed:	July 2012				
Information Sources:					
Data Entry:	Date First Entered:	1993 (Hornsby Shire Heritage Study)	Date Updated:	2012 (GML)	Status: Basic

E51

Hornsby Heritage Inventory

State Heritage Inventory

Study Number Hornsby Heritage Study Stage 5

Item Name: Garden

Location: 22 Cheltenham Road, Cheltenham

Images:



Caption: Aerial photo of 22 Cheltenham Road, Cheltenham showing lawn with perimeter plantings of ornamental shrubs and trees.

Hornsby Heritage Inventory

State Heritage Inventory

Study Number Hornsby Heritage Study Stage 5

<text><text>

Caption: 22 Cheltenham Road viewed from across The Crescent showing prominent golden cypresses flanking the corner pedestrian entry. White 'pool' fence is discordant element in streetscape.

E51

Hornsby Heritage Inventory

State Heritage Inventory

Study Number

Hornsby Heritage Study Stage 5

Item Name: Garden Location: 22 Cheltenham Road, Cheltenham



Caption: Side view of garden at 22 Cheltenham Road showing sandstone block fence with hedge above. Double garage matches architectural style of the house. Copyright: Chris Betteridge, Musecape for GML Image by: Chris Betteridge, Musecape for GML Image Date: July 2012 Image Number: Image Path: Image File: Thumb Nail Path: Thumb Nail File:

E51

Hornsby Heritage Inventory

State Heritage Inventory

Study Number Hornsby Heritage Study Stage 5

Item Name: Garden

Location: 22 Cheltenham Road, Cheltenham



Caption: View into front garden showing old Camellia japonica in a brick edged planter, sandstone 'crazy' paved path, lawn and perimeter plantings. Copyright: Chris Betteridge, Musecape for GML Image by: Chris Betteridge, Musecape for GML Image Date: July 2012 Image Number: Image Path: Image File: Thumb Nail Path: Thumb Nail File:

E51

Hornsby Heritage Inventory

State Heritage Inventory

Study Number Hornsby Heritage Study Stage 5

Item Name: Garden

Location: 22 Cheltenham Road, Cheltenham



Caption: Sandstone block boundary fence with timber gate to pedestrian entrance at corner of Cheltenham Road and The Crescent. Copyright: Google Earth, GML 2012 Image by: Google Earth, Musecape for GML 2012 Image Date: July 2012 Image Number: Image Path: Image File: Thumb Nail Path: Thumb Nail File:

	Hornsby Heritage Ir	nvento	ry		E52	
	sby Heritag	Study Number Je Study Stage 5				
Iter	m Name: Gardens					
	ocation: 10-12 The Boulevard,	Chelten				
Address: Suburb / Nearest Town:	10-12 The Boulevard Cheltenham		Planning: Historic Regi	on:	Sydney	
Local Govt Area: State: Other/ Former Names:	Hornsby NSW		Parish: County:		Cumberland	
Area/Group/ Complex: Aboriginal Area: Curtilage/ Boundary:			Group ID:			
Item Type:	Landscape	Group:	Parks, gardens and trees	Category:	Residential garden	
Owner:	Mrs J.L.M. Khoo					
Admin Codes:		Code 2:		Code 3:		
Current Use:	Residential					
Former Uses:						
Assessed Significance:	Local		Significance:	Local		
Statement of Significance:	Despite alterations since the 1993 Heritage Study, this garden retains considerable original fabric representative of its period and has local aesthetic significance derived from mature tree and shrub plantings.					
Historical Notes or Provenance:	Garden layout and mature plantings are	e consistent	with the period o	f construction	of the house.	
Themes:	National Theme	State Ther	ne	Local Them	e:	
	Developing local, regional and national economies / and Developing		nt – cultural	Horticulture		
	Australia's cultural life Endeavour.			Landscape modification		
Designer:						
Maker / Builder:						
Year Started:		Year Completed	1:	Circa: 1920s	5	
Physical Description:	Garden of Inter-war bungalow with surviving period landscape elements including two mature specimens of <i>Phoenix canariensis</i> (Canary Island Date Palm), a mature <i>Washingtonia robusta</i> (Fan Palm) and two cypresses with glaucous foliage on lawn. Old camellias and other shrubs in					

State Heritage Inventory Date: 19/03/2013

Page 1

This report was produced using the Heritage Database Software provided by the Heritage Branch, NSW Department of Planning.

Hornsby Heritage Inventory

State Heritage Inventory

E52

Study Number Hornsby Heritage Study Stage 5

	Item Name:	Gardens				-
	Location:	10-12 The	Boulevard, Ch	neltenham		
			its south western side ne Magnolia) and a d		•	
	bed (se rails an now lea	e air photo bel d brick gate po ds to a recent	et front hedge record ow) and more recent sts capped with sand brick double garage to the front side of th	ly by a timber picket Istone. The gravel d with pyramidal tiled	front fence with to rive on the wester	op and bottom n side of the lot
Physical Condition:		on of trees app ment by arboris	eared generally good	d from street but deta	ailed analysis of c	ondition requires
Modification	Two tre	e applications	2006, 2010			
Dates:	DA and	Construction (Certificate for residen	itial alterations and a	additions 2010/201	1
Recommended Management:	Retain	and conserve s	significant original pla	intings and landscap	be character.	
Management:	Retain	on LEP schedu	ıle.			
Further Comments:						
Criteria a)						
Criteria b)						
Criteria c)			nsiderable original fa derived from mature			as local
Criteria d) Criteria e) Criteria f)						
Criteria g)	This ga	rden retains co	nsiderable original fa	abric representative	of its period.	
Integrity / Intactness:	Garden	retains many o	original features.			
References:	Author		Title		Year	
Studies:	Author		Title	Number	Year	
		al Murphy Wu	Hornsby Shire Heritage Study		1993	
Parcels:	Parcel	Code	Lot Number	Section	Plan Code	Plan Number
State Heritage I	nventorv					
Date: 19/03/201			Full Report with In	nages		Page 2

This report was produced using the Heritage Database Software provided by the Heritage Branch, NSW Department of Planning.

SHI	Num	ber
-----	-----	-----

State Heritage Inventory

E52

Study Nun	nber
Hornsby Heritage Stu	dy
Stage	

Ite	m Name: Garde	ens					
	Location: 10-12	The	Boulevard,	Chelten	ham		
			Lot 25			DP	5440
			Lot 26			DP	5440
Latitude:			Longitude:				
Location validity:			Spatial Accura	icy:			
Map Name:			Map Scale:				
AMG Zone:			Easting:			Northing:	:
Listings:	Name:		Title:		Number:	Date):
	Local Environme Plan Heritage St		Hornsby Shire Study (1993)	Heritage	L143	22.0	7.94
Zoning:	Residential AS (Low D	ensity – Sensitiv	e Lands) ur	nder the HSLE	EP 1994.	
Owner's Name:	Mrs J.L.M. Khoo)					
Form Completed By:	Godden Mackay	[,] Logai	n Heritage Consu	ultants (GM	L)		
Date Form Completed:	December 2012						
Information Sources:							
Data Entry:	Date First Entered:		8 (Hornsby e Heritage y)	Date Updated:	2012 (GM	IL)	Status: Basic

E52

Hornsby Heritage Inventory

State Heritage Inventory

Study Number Hornsby Heritage Study Stage 5

Item Name: Gardens

Location: 10-12 The Boulevard, Cheltenham

Images:



Caption: Air photo of 10-12 The Boulevard, Cheltenham, showing mature palms and conifers. Since this image was captured, alterations include a new front fence, drive and double garage.

Copyright: Google Earth, GML 2012 Image by: Google Earth, Musecape for GML 2012 Image Date: July 2012 Image Number: Image Path: Image File: Thumb Nail Path: Thumb Nail File:

E52

Hornsby Heritage Inventory

State Heritage Inventory

Study Number Hornsby Heritage Study Stage 5

Item Name: Gardens

Location: 10-12 The Boulevard, Cheltenham



Caption: 10-12 The Boulevarde, Cheltenham, showing recent front fence and group of mature palms and conifers on front lawn. Blue structure is a trampoline.Copyright: GML 2012

Image by: Chris Betteridge, Musecape, for GML, July 2012 Image Date: July 2012 Image Number: Image Path: Image File: Thumb Nail Path: Thumb Nail File:

Hornsby Heritage Inventory

State Heritage Inventory

Study Number Hornsby Heritage Study Stage 5

<text><text>

Caption: 10-12 The Boulevarde, Cheltenham viewed from eastern side showing shrubbery inside front fence and mature palms and conifers on front lawn. Copyright: GML 2012 Image by: Chris Betteridge, Musecape 2012 for GML Image Date: July 2012 Image Number: Image Path: Image File: Thumb Nail Path: Thumb Nail File:

Hornsby Heritage Inventory

State Heritage Inventory

Study Number Hornsby Heritage Study Stage 5

Item Name: Gardens

Location: 10-12 The Boulevard, Cheltenham



Caption: Driveway on eastern side of property showing recent brick gateposts and timber picket fence. Copyright: GML 2012 Image by: Chris Betteridge, Musecape, for GML 2012 Image Date: July 2012 Image Number: Image Path: Image File: Thumb Nail Path: Thumb Nail File:

State Heritage Inventory

E53

Item Name:	Garden				
Location:	44 The Crescent, Ch	neltenha	am		
Address:	44 The Crescent		Plann	•	
Suburb / Nearest Town:	Cheltenham		Histo	ric Region:	Sydney
Local Govt Area:	Hornsby		Paris		
State:	NSW		Coun	ty:	Cumberland
Other/Former Names: Area/Group/Complex:			Grou	n ID:	
Aboriginal Area:			Orou	שו ק.	
Curtilage/Boundary:					
Item Type:	Landscape	Group:	Parks,	Category:	Residential
liell I Jper		0.00p	gardens and trees	e alogei ji	garden
Owner:	Mr W.R. Price and Ms B.A	A. Price			
Admin Codes:		Cod	e 2:	Code	3:
Current Use:	Residential				
Former Uses:					
Assessed	Local	-	orsed	Local	
Significance:	Fina condatona houndary	•	ificance:	mont in the str	actores of both
Statement of Significance:	Fine sandstone boundary The Crescent and The Pro	•			•
orginnouriou	interpreting the former ga			en e	
Historical Notes or	The fence appears to be o	•	•	1940s house	previously on the
Provenance:	site prior to demolition and	d subdivis	ion.		
Themes:	National Theme		e Theme	Local	Theme:
	Developing local, regional and national economies /		ronment – cul		ulture
	Developing Australia's		scape / Creati eavour.	ve Landso	cape modification
	cultural life				
Designer:					
Maker / Builder:					
Year Started:		Year		Circa:	
		Con	pleted:	c1940s	5

State Heritage Inventory

E53

Item Name:	Garden
Location:	44 The Crescent, Cheltenham
Physical Description:	Recent formal garden associated with a new two-storey residence built after the demolition of the c1940 house previously on the site. The lot was also subdivided, with a new house (28 The Promenade) being built in the rear garden of the former house. Most of the garden features for which the property was recommended for listing in the 1993 Heritage Listing have been removed, apart from the fine rusticated sandstone boundary fence which has been rebuilt or at least repointed since construction of the new dwelling. This fence continues along the original side boundary in The Promenade. Old camellias flanking the pedestrian entry may be remnants of the old garden. Street trees along side of property in The Promenade are <i>Lophostemon confertus</i> (Brush Box) with one <i>Jacaranda mimosifolia</i> beside the side drive to No.44.
Physical Condition:	Fence of 44 The Crescent has been rebuilt and / or repointed and is in good condition. Fence along 28 The Promenade appears original and has not been repointed.
Modification Dates:	DA for extension and renovation of existing main dwelling, demolition of existing garage 2003
	Construction certificate for demolition of existing dwelling and erection of new dwelling 2005
	DA and construction certificate for a swimming pool, widening of the existing driveway and erection of a carport 2001
	Section 96(1) DA to correct conditions of consent 2004
	Section 96(2) DA modification to demolish existing dwelling and rebuild new dwelling 2004
Recommended Management:	Maintain boundary fence to conserve heritage values. Where necessary, repoint with appropriate mortar to match original.
Management:	Modify LEP listing to include boundary fence of 28 The Promenade and 44 The Crescent as an archaeological item or specific built element and remove listing of garden.
Further Comments:	
Criteria a)	
Criteria b)	
Criteria c)	Fine sandstone boundary fence is prominent element in the streetscape of both The Crescent and The Promenade, with local aesthetic significance and interpreting the former garden on the site.
Criteria d)	
Criteria e)	
State Heritage Inventory Date: 19/03/2013	Full Report with Images Page 2 t was produced using the Heritage Database Software provided by the Heritage Branch, NSW Department of Planning. Page 2

State Heritage Inventory

E53

	Study Number
Hornsby Heritag	ge Study
-	Stage 5

Item Name: Garden Location: 44 The Crescent, Cheltenham Criteria f) Criteria g) Integrity / Intactness: House replaced by new two-storey residence and garden has been largely replaced except for significant sandstone boundary fence which has been restored along boundry of No.44 and extends along 28The Promenade. References: Author Title Year Studies: Author Title Number Year Perumal I 164 1993 Hornsby Murphy Wu Shire Pty Ltd Heritage Study Parcels: Parcel Code Section Plan Code Plan Lot Number Number Lot 1 DP 18542 Latitude: Longitude: Location validity: Spatial Accuracy: Map Scale: Map Name: AMG Zone: Easting: Northing: Name: Number: Listings: Title: Date: Local Hornsby 22.07.94 Environmental Shire Plan Heritage Heritage Study Study (1993) Zoning: Residential AS (Low Density – Sensitive Lands) under the HSLEP 1994. **Owner's Name:** Mr W.R. Price and Ms B.A. Price Form Completed By: Godden Mackay Logan Heritage Consultants (GML) **Date Form** December 2012 Completed:

Information Sources:

State Heritage Inventory

E53

Study Number Hornsby Heritage Study Stage 5

	Garden 44 The Cres	cent, Chel	tenham		
Data Entry:	Date First Entered:	1993 (Hornsby Shire Heritage Study)	Date Updated:	2012 (GML)	Status: Basic

Images:



Caption: Aerial photo showing 44 The Crescent (house marked with 'A' in red dot) showing large new house with large garage, in-ground pool and modern formal garden that replaces former listed garden. **Copyright:** Google Earth for GML

Image by: Google Earth for GML Image Date: July 2012 Image Number: Image Path: Image File: Thumb Nail Path: Thumb Nail File:

E53

Hornsby Heritage Inventory

State Heritage Inventory

Study Number Hornsby Heritage Study Stage 5

Item Name: Garden Location: 44 The Crescent, Cheltenham




Caption: View across the intersection of The Promenade (right) and The Crescent (left) showing new two-storey house and original fine sandstone fence. Copyright: Chris Betteridge, Musecape for GML Image by: Chris Betteridge, Musecape for GML Image Date: July 2012 Image Number: Image Path: Image File: Thumb Nail Path:

Thumb Nail File:

Hornsby Heritage Inventory

State Heritage Inventory

Study Number Hornsby Heritage Study Stage 5



Caption: Side boundary of 44 The Crescent showing rebuilt / repointed fence with castellated section at far left. This style continues along the side boundary to include the front fence of new lot at 28 The Promenade. New garden of No.44 is highly stylised formal garden with geometric squares of box and other hedging and standard deciduous trees (*Robinia* sp.).

Copyright: Chris Betteridge, Musecape for GML Image by: Chris Betteridge, Musecape for GML Image Date: July 2012 Image Number: Image Path: Image File: Thumb Nail Path:

Thumb Nail File:

E53

Hornsby Heritage Inventory

State Heritage Inventory

Study Number Hornsby Heritage Study Stage 5

Item Name: Garden

Location: 44 The Crescent, Cheltenham



Caption: Side boundary of 44 The Crescent showing the rebuilt / repointed sandstone fence and new carport / garage.

Hornsby Heritage Inventory

State Heritage Inventory

Study Number Hornsby Heritage Study Stage 5

Item Name: Garden Location: 44 The Crescent, Cheltenham



Caption: Former side boundary fence of 44 The Crescent shown continuing along The Promenade to form the front fence of 28 The Promenade. This section has not been repointed.

State Heritage Inventory

E54

Item Name:	Garden
------------	--------

Location:	46 The Crescent, Chelt	enham				
Address: Suburb / Nearest Town: Local Govt Area: State: Other/Former Names: Area/Group/Complex: Aboriginal Area: Curtilage/Boundary:	46 The Crescent Cheltenham Hornsby NSW		Planning: Historic Reg Parish: County: Group ID:	gion:	Sydney Cumberland	
Item Type:	Landscape	Group:	Parks, gardens and trees	Category:	Residential garden	
Owner:	Mr R.G.O. Robertson					
Admin Codes:		Code 2:		Code 3:		
Current Use:	Residential					
Former Uses:						
Assessed Significance:	Local	Endorsed Local Significance:				
Statement of Significance:	Largely intact front garden of a 1940s house with fine front fence, row of cypresses and relatively rare garden arbour. Local aesthetic significance and representative of a particular period garden style.					
Historical Notes or Provenance:	Garden layout and mature plan	tings are con	isistent with per	iod of construe	ction of house.	
Themes:	National Theme	State Ther	me	Local Them	ie:	
				Suburban ho	omes	
				Horticulture		
				Landscape modification		
Designer:						
Maker / Builder:						
Year Started:		Year Completee	d:	Circa: c1940s		
Physical Description:	Garden to c1948 house with fine sandstone front boundary fence, heavy timber diagonal lattice pedestrian and vehicle gates, row of mature golden Italian Cypress along northwestern boundary and probably original timber arbour at southeastern corner of house. Side front fence is original timber-framed panels with wire mesh type. Side drive of flagstone strips with central turfed strip. Front lawn with Japanese maples in front of house.					

State Heritage Inventory

E54

					etage e		
Item Name	Garden						
Location	: 46 The Cre	scent, Chelt	tenham				
Physical Condition:	Some of plants appears slightly		992 report appear t	o have been removed	and property		
Modification Dates:							
Recommended Management:	•	Encourage retention and conservation of significant elements including repair / restoration of timber arbour.					
Management:	Retain on LEP	Schedule.					
Further Comments:							
Criteria a)							
Criteria b)							
Criteria c)		•	its largely intact frond relatively rare ga	ont garden of a 1940s h arden arbour.	ouse with fine		
Criteria d)							
Criteria e)							
Criteria f)							
Criteria g)							
Integrity / Intactness:			•	cluding timber arbour, timber vehicle and ped			
References:	Author	Title		Year			
Studies:	Author	Title	Number	Year			
	Perumal Murphy Wu Pty Ltd	Hornsby Shire Heritage Study	L165	1993			
Parcels:	Parcel Code	Lot Number	Section	Plan Code	Plan Number		
		Lot 2		DP	18542		
Latitude:		Longitude:					
Location validity:		Spatial Accuracy:					
Map Name:		Map Scale:					
AMG Zone:		Easting:		Northing:			
Listings:	Name:	Title:	Number:	Date:			

State Heritage Inventory

E54

					Stage 5	
Item Name:	Garden					
Location:	46 The Cres	scent, Chelt	enham			
	Local Environmental Plan Heritage Study	Hornsby Shire Heritage Study (1993)			22.07.94	
Zoning:	Residential AS	(Low Density –	Sensitive Lan	ds) under the HS	SLEP 1994.	
Owner's Name:	Mr R.G.O. Robe	ertson				
Form Completed By:	Godden Macka	Godden Mackay Logan Heritage Consultants (GML)				
Date Form Completed:	July 2012					
Information Sources:						
Data Entry:	Date First Entered:	1993 (Hornsby Shire Heritage Study)	Date Updated:	2012 (GML)	Status: Basic	

E54

Hornsby Heritage Inventory

State Heritage Inventory

Study Number Hornsby Heritage Study Stage 5

Item Name: Garden

Location: 46 The Crescent, Cheltenham

Images:



Caption: Aerial photo of 46 The Crescent (house marked by 'A' in red dot, showing row of 'pencil' golden cypress along one boundary Copyright: Google Earth, GML 2012 Image by: Google Earth, Musecape for GML Image Date: July 2012 Image Number: Image Path: Image File: Thumb Nail Path: Thumb Nail File:

E54


Stage 5

Hornsby Heritage Inventory

State Heritage Inventory

Study Number Hornsby Heritage Study

Item Name: Garden Location: 46 The Crescent, Cheltenham



Caption: View of garden from opposite side of The Crescent showing front boundary fence and row of golden cypress (right).

Copyright: GML 2012 Image by: Musecape for GML Image Date: July 2012 Image Number: Image Path: Image File: Thumb Nail Path: Thumb Nail File:


E54

Hornsby Heritage Inventory

State Heritage Inventory

Study Number Hornsby Heritage Study Stage 5

Item Name: Garden Location: 46 The Crescent, Cheltenham



Caption: Intact house with fine sandstone fence and timber gate. Copyright: GML 2012 Image by: Musecape for GML Image Date: July 2012 Image Number: Image Path: Image File: Thumb Nail Path: Thumb Nail File:

E54

Hornsby Heritage Inventory

State Heritage Inventory

Study Number Hornsby Heritage Study Stage 5

Item Name: Garden

Location: 46 The Crescent, Cheltenham



Caption: Original heavy timber diagonal lattice pedestrian gate in need of repainting. Copyright: GML 2012 Image by: Musecape for GML Image Date: July 2012 Image Number: Image Path: Image File: Thumb Nail Path: Thumb Nail File:

E54

Hornsby Heritage Inventory

State Heritage Inventory

Study Number Hornsby Heritage Study Stage 5

Item Name: Garden Location: 46 The Crescent, Cheltenham



Caption: Relatively rare timber garden arbour in need of repair / restoration. Side fence is original timber-framed type with wire mesh panels. Copyright: GML 2012 Image by: Musecape for GML Image Date: July 2012 Image Number: Image Path: Image File: Thumb Nail Path: Thumb Nail File:

по	msby nemaye m	ventor	у		E55
	State Heritage Inventory				
Item Name:	Garden				
Location:	48 The Crescent, Chelte	enham			
nAddress: Suburb / Nearest Town: Local Govt Area:	48 The Crescent Cheltenham Hornsby		Planning Historic F Parish:		Sydney
State: Other/Former Names:	NSW		County:		Cumberland
Area/Group/Complex: Aboriginal Area: Curtilage/Boundary:			Group ID		
Item Type:	Landscape	Group:	Parks, gardens and trees	Category:	Residential garden
Owner:	Mrs J.C. Rubel				
Admin Codes:		Code 2:		Code 3:	
Current Use:	Residential				
Former Uses:					
Assessed Significance:		Endorsed Significar		Local	
Statement of Significance:	Significance reduced by loss of g but remaining early plantings and properties at 46 and 44 The Cre	d sandstone		-	
Historical Notes or Provenance:	Garden layout and mature planti	ngs are con	sistent with p	eriod of constru	ction of house.
Themes:	National Theme	State The	me	Local Them	ie:
	Developing local, regional and	Environme	ent – cultural	Suburban ho	omes
	national economies /		landscape/ Creative Horticulture		
	Developing Australia's cultural life	Endeavour.		Landscape modification	
Designer:					
Maker / Builder:					
Year Started:		Year Complete		Circa: c1940s	
Physical Description:	Front garden of an intact (front e period sandstone front fence and house. Shrubs include camellias trees in the garden.	d some remr	nant plantings	s typical of the p	eriod of the
State Heritage Inventory					

Hornsby Heritage Inventory

E55

State Heritage Inventory

E55

Study Number Hornsby Heritage Study Stage 5

Item Name:	Garden						
Location:	48 The Cres	cent, Chelte	nham				
Physical Condition:	former gravel dri in 1992 also app number of decidi	The steel front gates mentioned in the 1992 inspection appear to have gone and the former gravel drive has been replaced with bitumen. Frangipani and Diosma mentioned in 1992 also appear to have been removed. Shrubs include camellias and azaleas but a number of deciduous trees had lost their leaves at time of inspection and could not be positively identified.					
Modification Dates:	DA and construc	tion certificate fo	or alterations and a	dditions 2012			
Recommended Management:	Retain front fenc significance.	e and remnant s	ignificant plantings	and maintain to cons	erve		
Management:	Retain on LEP S	chedule.					
Further Comments:							
Criteria a)							
Criteria b)							
Criteria c)	Aesthetic signific which retains cor			plantings and sandst	one front fence		
Criteria d)							
Criteria e)							
Criteria f)							
Criteria g)							
Integrity / Intactness:	-			ast Heritage Study bu significant plantings.	ut garden		
References:	Author	Title		Year			
Studies:	Author	Title	Number	Year			
	Perumal Murphy Wu Pty Ltd	Hornsby Shire Heritage Study	L166	1993			
Parcels:	Parcel Code	Lot Number	Section	Plan Code	Plan Number		
		Lot 3		DP	18542		
Latitude:		Longitude:					
Location validity:		Spatial Accuracy:					
Map Name:		Map Scale:					
AMG Zone:		Easting:		Northing:			
Listings:	Name:	Title:	Number:	Date:			
State Heritage Inventory Date: 19/03/2013		Full Report with	Images		Page 2		

Date: 19/03/2013

Full Report with Images

This report was produced using the Heritage Database Software provided by the Heritage Branch, NSW Department of Planning.

Hornsby Heritage Inventory

State Heritage Inventory Study Number Hornsby Heritage Study Stage 5 Item Name: Garden Location: 48 The Crescent, Cheltenham 22.07.94 Hornsby Local Shire Environmental Plan Heritage Heritage Study Study (1993) Zoning: Residential AS (Low Density - Sensitive Lands) under the HSLEP 1994. **Owner's Name:** Mrs J.C. Rubel Form Completed By: Godden Mackay Logan Heritage Consultants (GML) **Date Form Completed:** December 2012 **Information Sources: Date First** 1993 Status: Basic Data Entry: Date 2012 (GML) Entered: Updated: (Hornsby Shire Heritage Study)

Hornsby Heritage Inventory

State Heritage Inventory

Study Number Hornsby Heritage Study Stage 5

Item Name: Garden

Location: 48 The Crescent, Cheltenham

Images:



Caption: Aerial photo with house at 48 The Crescent marked with 'A' in red dot. (Source: Google Earth) Copyright: Google Earth, GML, July 2012 Image by: Google Earth, GML Image Date: July 2012 Image Number: Image Path: Image File: Thumb Nail Path: Thumb Nail File:

E55

Hornsby Heritage Inventory

State Heritage Inventory

Study Number

Hornsby Heritage Study Stage 5

Item Name: Garden Location: 48 The Crescent, Cheltenham



Caption: View to 48 The Crescent from opposite side of street showing c1940s two-storey house with fine sandstone front fence continuing along front of 46. Copyright: Chris Betteridge, Musecape for GML, July 2012 Image by: Chris Betteridge, Musecape for GML Image Date: July 2012 Image Number: Image Path: Image File: Thumb Nail Path: Thumb Nail File:

E55

Hornsby Heritage Inventory

State Heritage Inventory

Study Number Hornsby Heritage Study Stage 5

Item Name: Garden Location: 48 The Crescent, Cheltenham



Caption: View to 48 The Crescent from opposite side of street showing c1940s two-storey house with fine sandstone front fence continuing alongside boundary of adjoining property. Copyright: Chris Betteridge, Musecape for GML, July 2012 Image by: Chris Betteridge, Musecape for GML Image Date: July 2012 Image Number: Image Path: Image File: Thumb Nail Path: Thumb Nail File:

	Hornsby He	eritage Ir	nvento	ory		E56
	State Herit	age Inventory	y	Horn	sby Herita	^{Study Number} ge Study Stage 5
Item	Name: Garden					
	cation: 7 The Prom	nenade, Ch	eltenhar			
Address: Suburb / Nearest Town:	7 The Promenade Cheltenham			Planning: Historic Reg	ion:	Sydney
Local Govt Area: State: Other/Former Names:	Hornsby NSW			Parish: County:		Cumberland
Area/Group/Comp lex: Aboriginal Area: Curtilage /Boundary:				Group ID:		
Item Type:	Landscape		Group:	Parks, gardens and trees	Category:	Residential garden
Owner:	Mrs J.C. Crum and Mr	L.R. Crum				
Admin Codes:			Code 2:		Code 3:	
Current Use:	Residential					
Former Uses:						
Assessed Significance:	Local		Endorsed	Significance:	Local	
Statement of Significance:	The garden retains de house.	sign elements a	and planting	s contemporary v	with the surviv	ing c1950s
Historical Notes or Provenance:						
Themes:	National Theme		State The	me	Local Them	le:
					Horticulture	
					Landscape r	nodification
Designer:						
Maker / Builder:						
Year Started:			Year Complete	d:	Circa: 1950	S
Physical Description:	Garden of a rendered (Deodar) and clipped s two-tiered planting incl and <i>Rosa banksiae</i> . O <i>Archontophoenix</i> sp. (garden.	shrubs around I luding <i>Ficus pu</i> Dld specimen of	awn. Low r <i>mila,</i> azalea f Callistemo	endered masonr as, <i>Lantana mont</i> <i>n</i> sp. (bottlebrush	y front fence c <i>evidensis</i> (ora n) in southwes	overed with nge cultivar) t corner and tal
State Heritage Inver Date: 19/03/2013	ntory	Full Report wit	th Images			Page 1

E56

State Heritage Inventory

E56

	Item Name: Garden				etage e
	Location: 7 The Pro	omenade, Chelt	enham		
Physical Condition:	Condition of Deoda qualified arborist.	r appeared good at th	e time of review b	ut this should be cor	roborated by a
Modification Dates:	BA for alterations a	nd additions 1997			
Recommended Management:					
Management:	Remove from LEP	schedule but include	Deodar on Signific	ant Tree Register.	
Further Comments:					
Criteria a)					
Criteria b)					
Criteria c)	Aesthetic significan	ce now primarily deriv	ved from mature D	eodar.	
Criteria d)					
Criteria e)					
Criteria f)					
Criteria g)					
Integrity / Intactness:		den including clipping ed from mature Deoda		clined since 1992 an	d significance
References:	Author	Title		Year	
Studies:	Author	Title	Number	Year	
	Perumal Murphy Wu Pty Ltd	Hornsby Shire Heritage Study	L168	1993	
Parcels:	Parcel Code	Lot Number	Section	Plan Code	Plan Number
		Lot 112		DP	9085
Latitude:		Longitude:			
Location validity	<i>r</i> :	Spatial Accuracy	:		
Map Name:		Map Scale:			
AMG Zone:		Easting:		Northing:	
Listings:	Name:	Title:	Number:	Date:	
	Local Environmental Plan Heritage Study	Hornsby Shire Heritage Study (1993)		22.07.94	

State Heritage Inventory

E56

					U
Item Name: Garden					
Location: 7 The Promenade, Cheltenham					
Zoning:	Residential AS (Low Density – Sensitive Lands) under the HSLEP 1994				
Owner's Name:	Mrs J.C. Crum and Mr L.R. Crum				
Form Completed By:	Godden Mackay Logan Heritage Consultants (GML)				
Date Form Completed:	October 2012				
Information Sources:					
Data Entry:	Date First Entered:	1994	Date Updated:	2012 (GML)	Status: Basic

E56

Hornsby Heritage Inventory

State Heritage Inventory

Study Number Hornsby Heritage Study Stage 5

Item Name: Garden

Location: 7 The Promenade, Cheltenham

Images:



Caption: Aerial photo of 7 The Promenade, Cheltenham, marked with 'A' in red dot. Copyright: GML 2012 Image by: Musecape for GML Image Date: July 2012 Image Number: Image Path: Image File: Thumb Nail Path: Thumb Nail File: